Re-visiting the City Al_715_Design Thesis

Annita Eftychiou M.Arch 2 Tutor: Andre Viljoen

STUDIO 02

Brief 1 London Road Car Park Vertical Farming

London Road Car Park Site Pictures








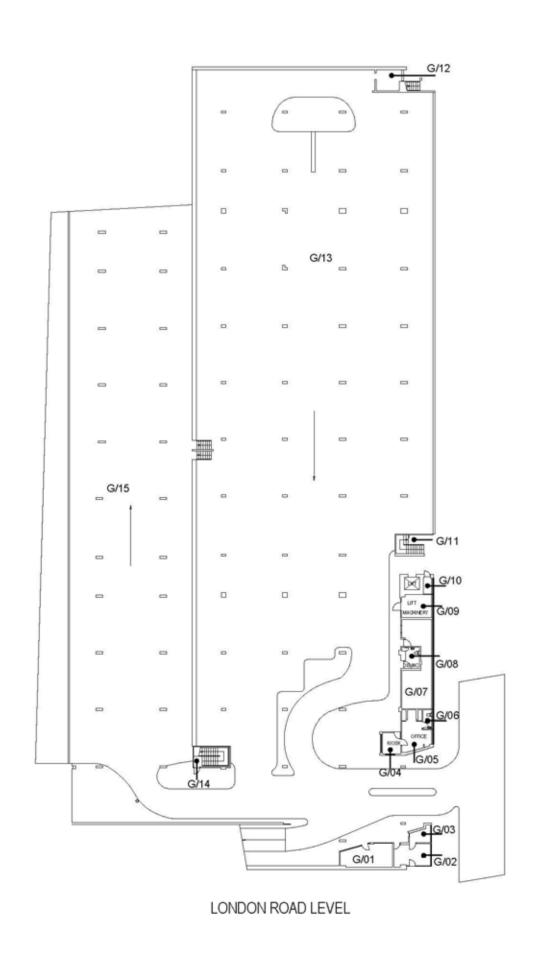


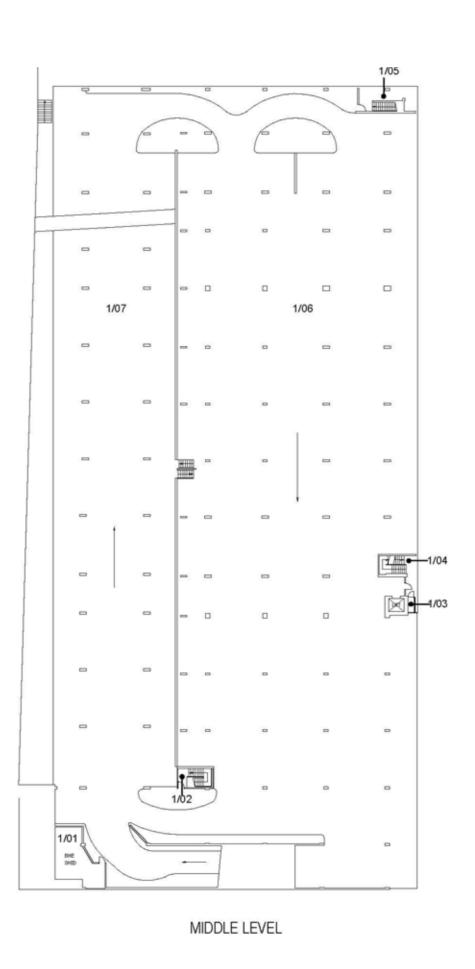


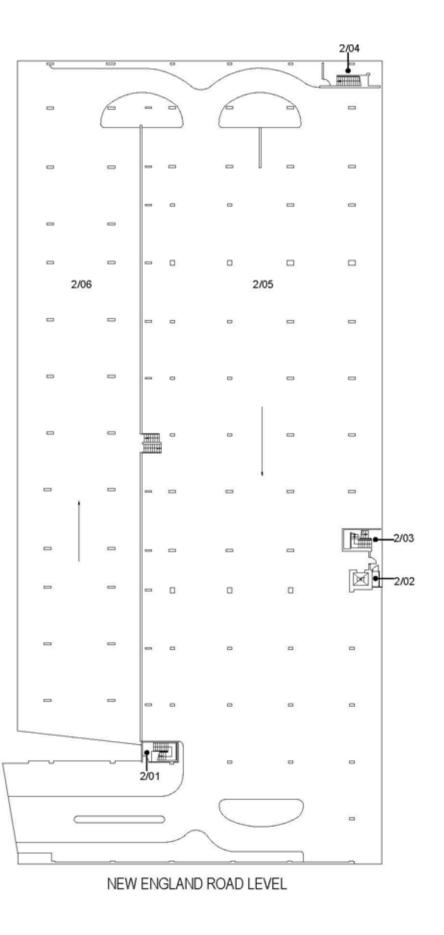




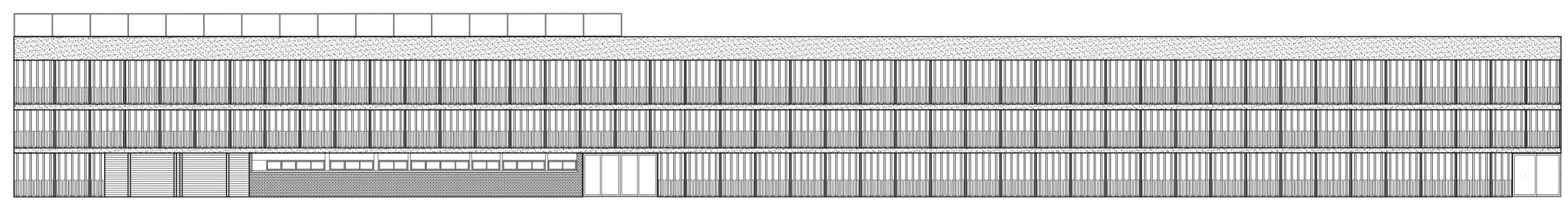
London Road Car Park Existing Site Plans








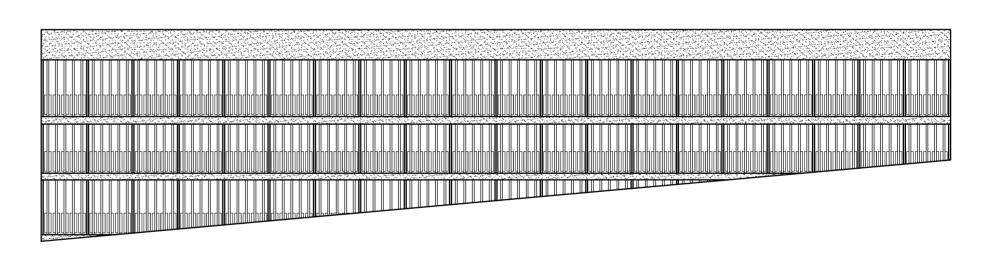
Existing Site Elevations



London Road Car Park East Elevation Scale 1:100




London Road Car Park South Elevation Scale 1:100




London Road Car Park North Elevation Scale 1:100

Concept Development 1



East view of the London Road Car Park

Concept Development 2



East view of the London Road Car Park

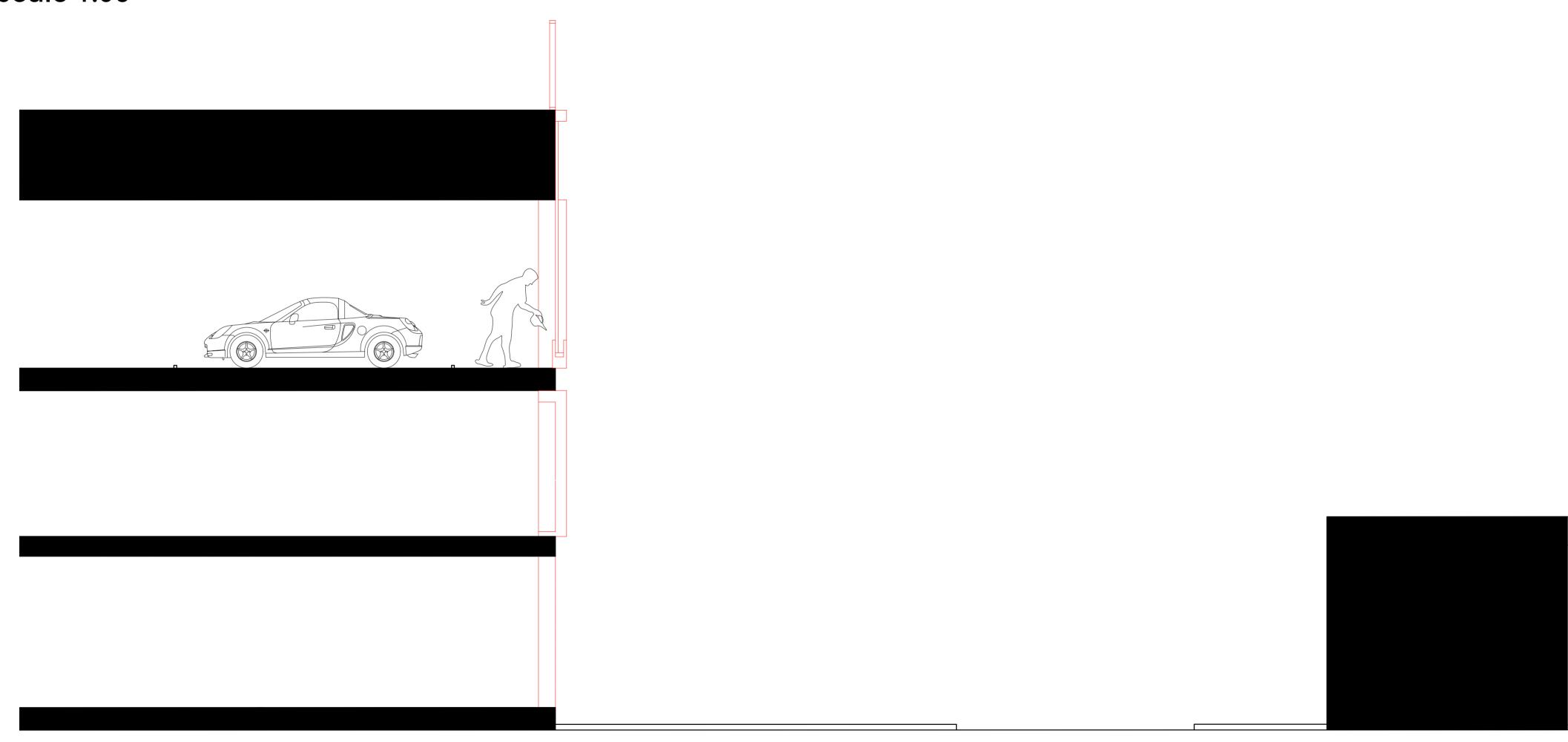
Concept Development 2 Plans

Plans Elevations Scale 1:100



Concept Development 2 Section

Section Scale 1:50



Testing how growers can access the vertical farm and how the crops can grow

Concept
Development 2
Visuals



Concept
Development 2
Visuals

Visuals In relation to context



Concept
Development 2
Visuals
Street View



Exploded Axo



Hotel Research





Site Analysis



TRANSECT DRAWING




Site Pictures

Jubilee Library







































Site Pictures


My Brighton Hotel

















Existing Hotel Rooms




Carousel Penthouse Suite Up to 2 adults 62sqm




Jade Circular 8ft King Up to 2 adults 35sqm



Bamboo Circular 8ft King Up to 2 adults 35sqm



Heaven King bed Up to 2 adults 20 sqm



Superior Double Room King bed, features floor to ceiling window Up to 2 adults 24sqm



Standard Double Room Double bed Up to 2 adults 24sqm

Historical Conext



Church street + Jubilee Street in 1870 Church street + Jubilee Street in 1910 Church street + Jubilee Street in 1930

Jubilee Street Though History



1971- The national Central School and adjoining buildings





1972 - Jubilee street showing demolition







1973 - Jubilee street became a car park

Existing Plans

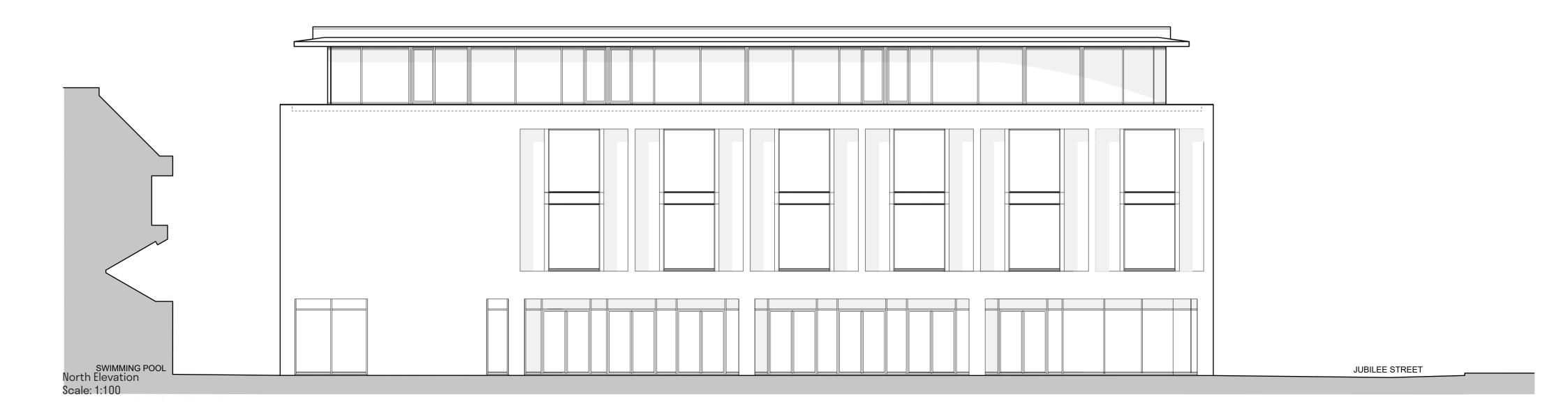


Existing Elevations

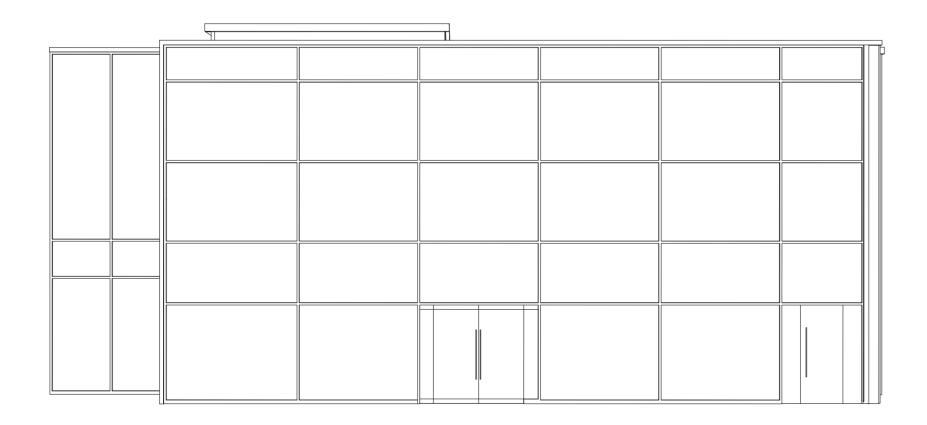
My Brighton Hotel



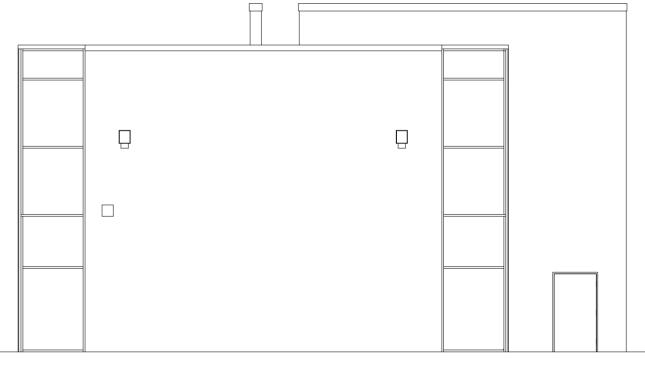
West Elevation Scale: 1:100



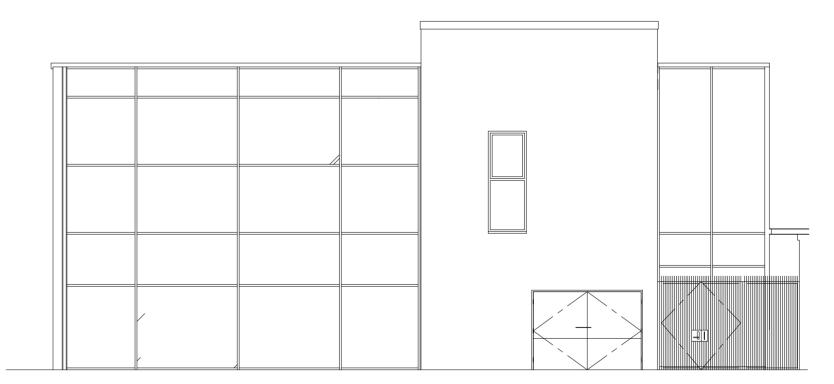
Existing Elevations My Brighton Hotel



West Elevation Scale: 1:100

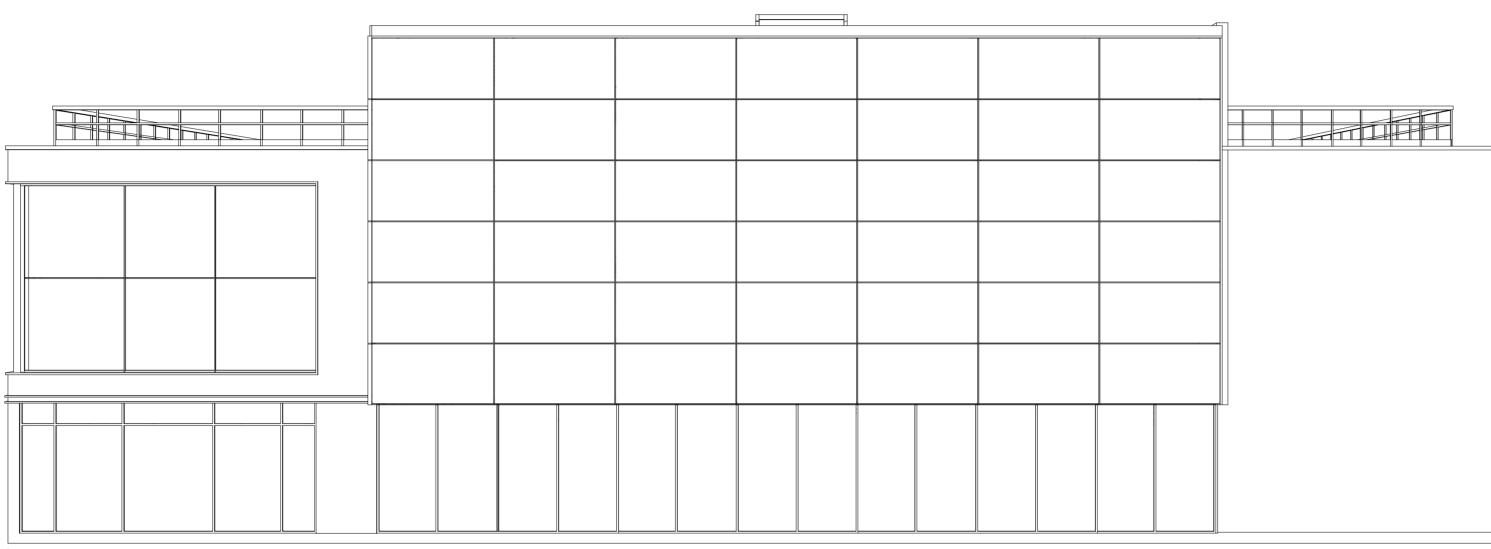


South Elevation Scale: 1:100

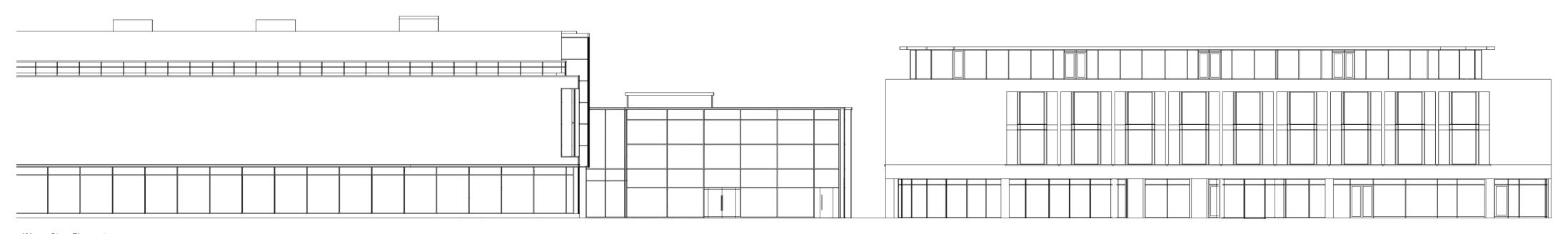


East Elevation Scale: 1:100

Existing Elevations My Brighton Hotel

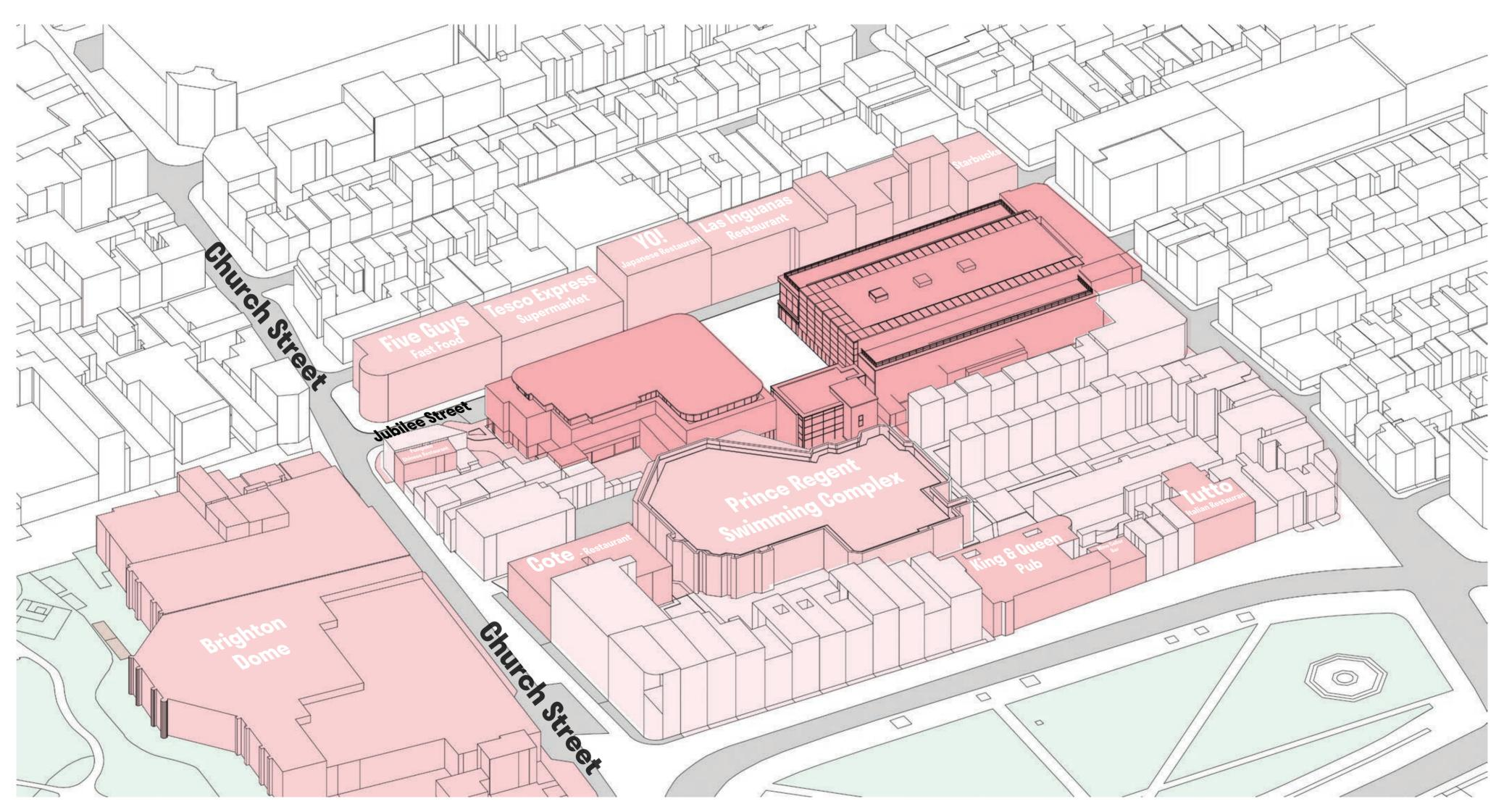


South Elevation Scale: 1:100

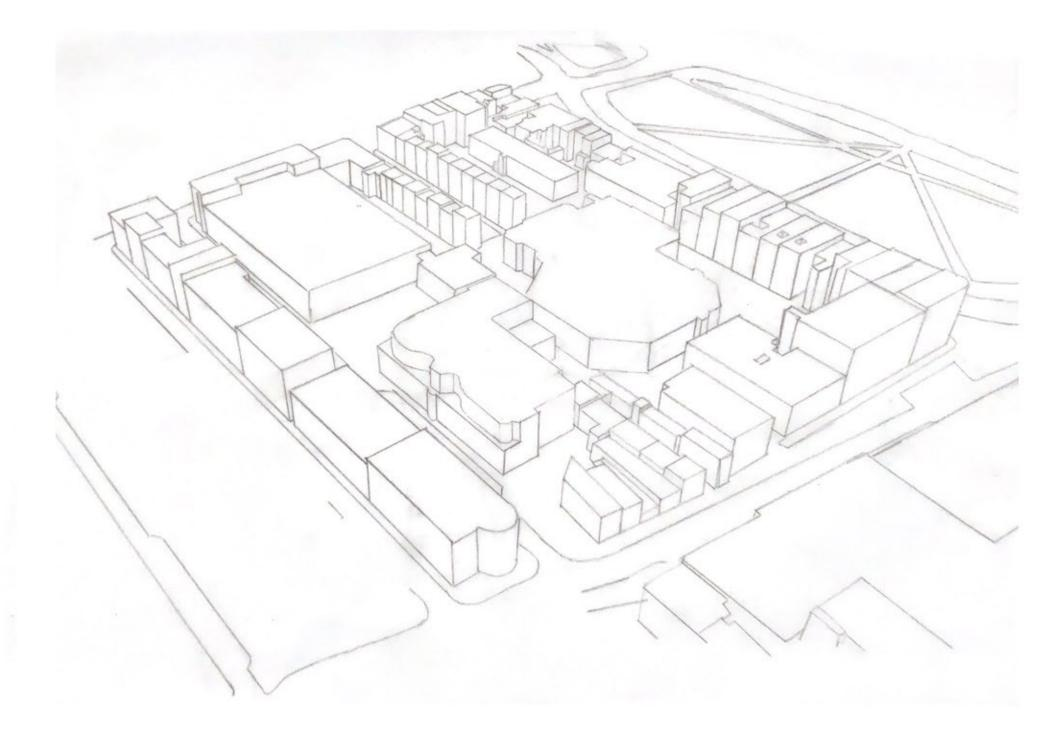


West Site Elevation Scale: 1:100

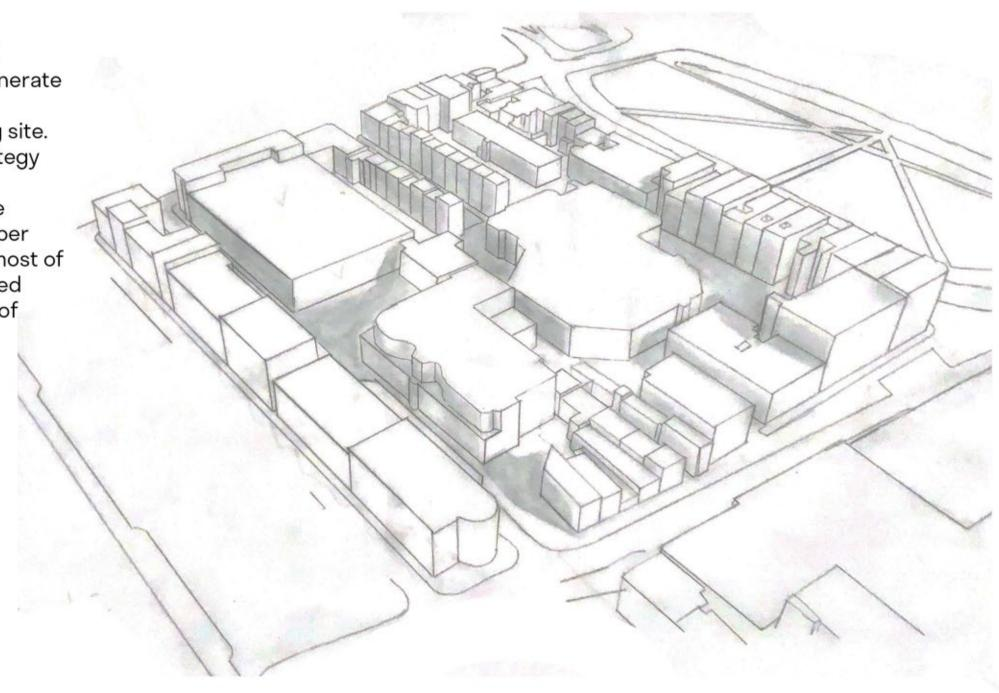
Context Study

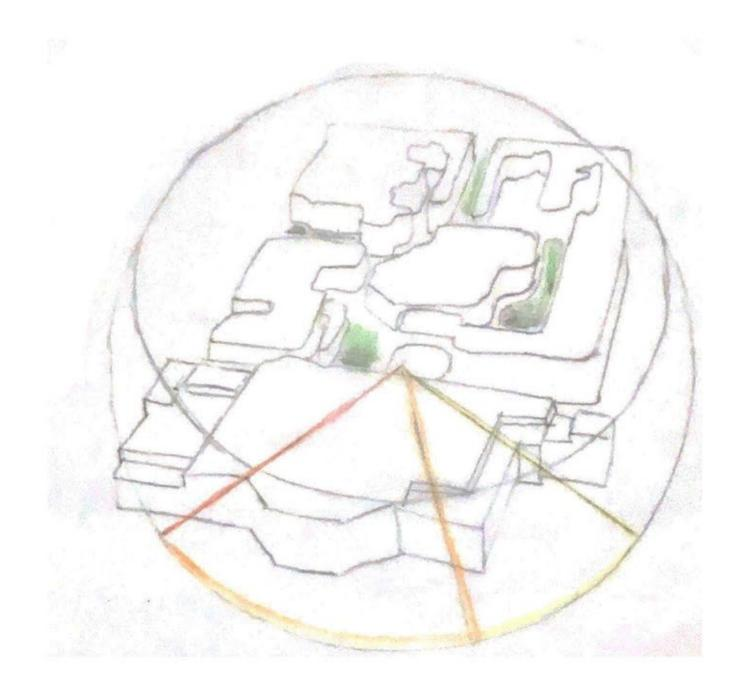


Church street as well as jubilee street provide rich urban context around the focus area. Through this exploration i have discovered the existing programs inclluding restaurants, cafes, bars, pubs and supermarket. Therefore, the proposed urban farm will incorporate and enhance the existing market by growing herbs and spices.



Shadow Study:
Through the digital 3D model Iwas able to generate shadow information regarding the existing site. It is an important strategy for the current thesis project as some of the crops require the proper sunlight. In this case most of the sunlight is attracted through the rooftops of each building.






Sunlight Study: Through the digital 3D model lwas able to generate sunlight information. It is an important element for the current thesis project as some of the crops require the proper sunlight.

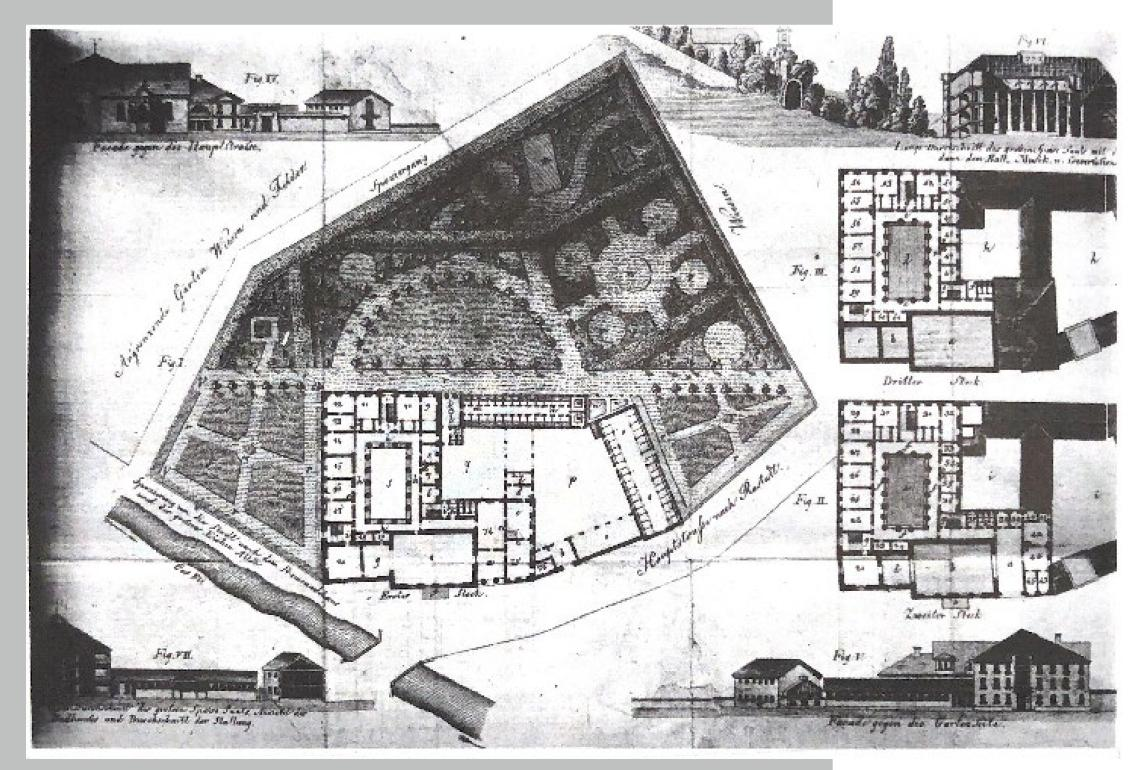
Design Development

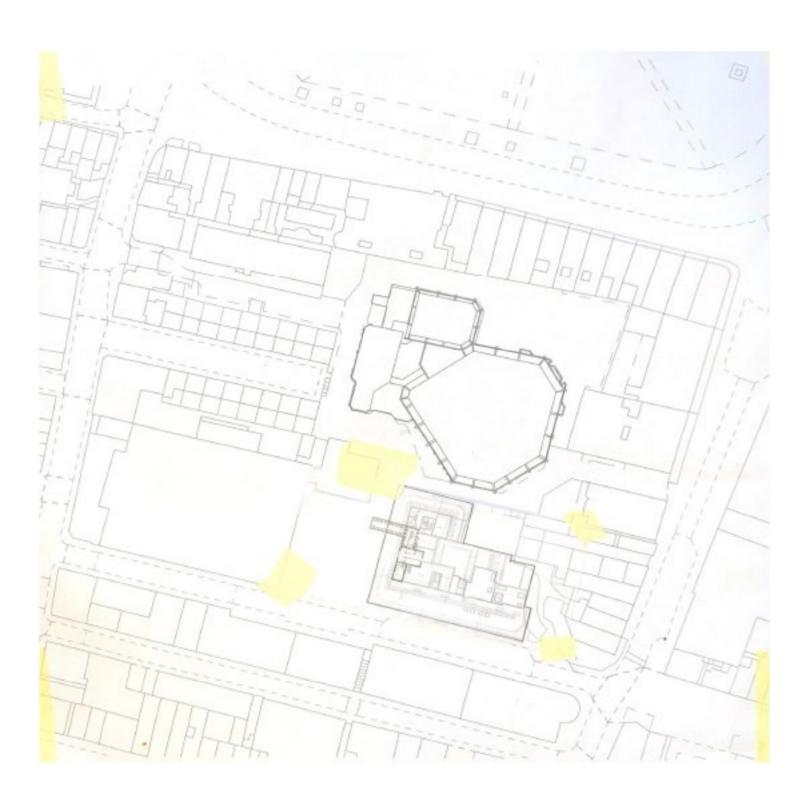
19th Century

Badischer Hof

Baden-Baden Covent converted to a hotel 1807-09




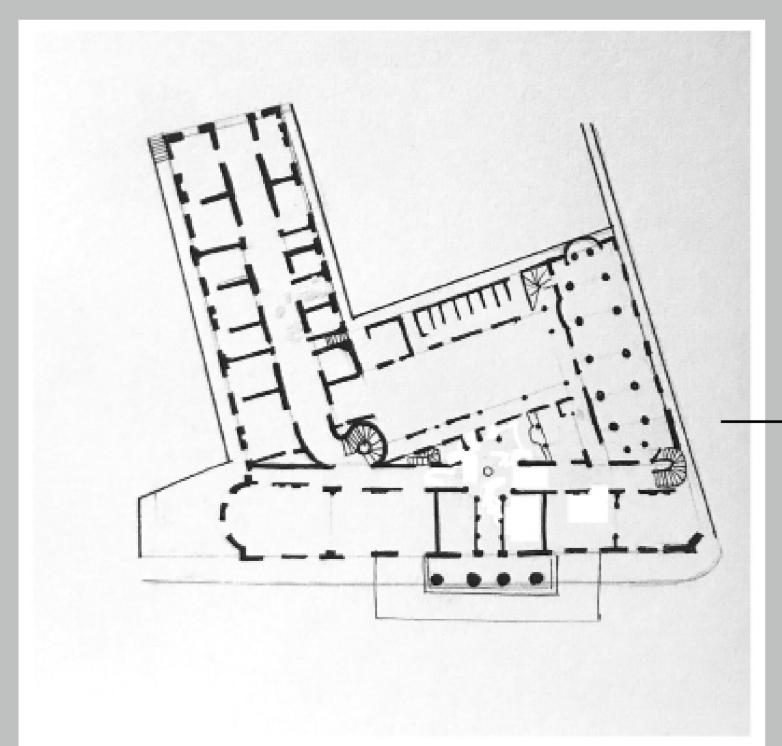




Badischer Hof building in Jubilee Street

Tremont House by Isaiah Rogers Boston 1827-30



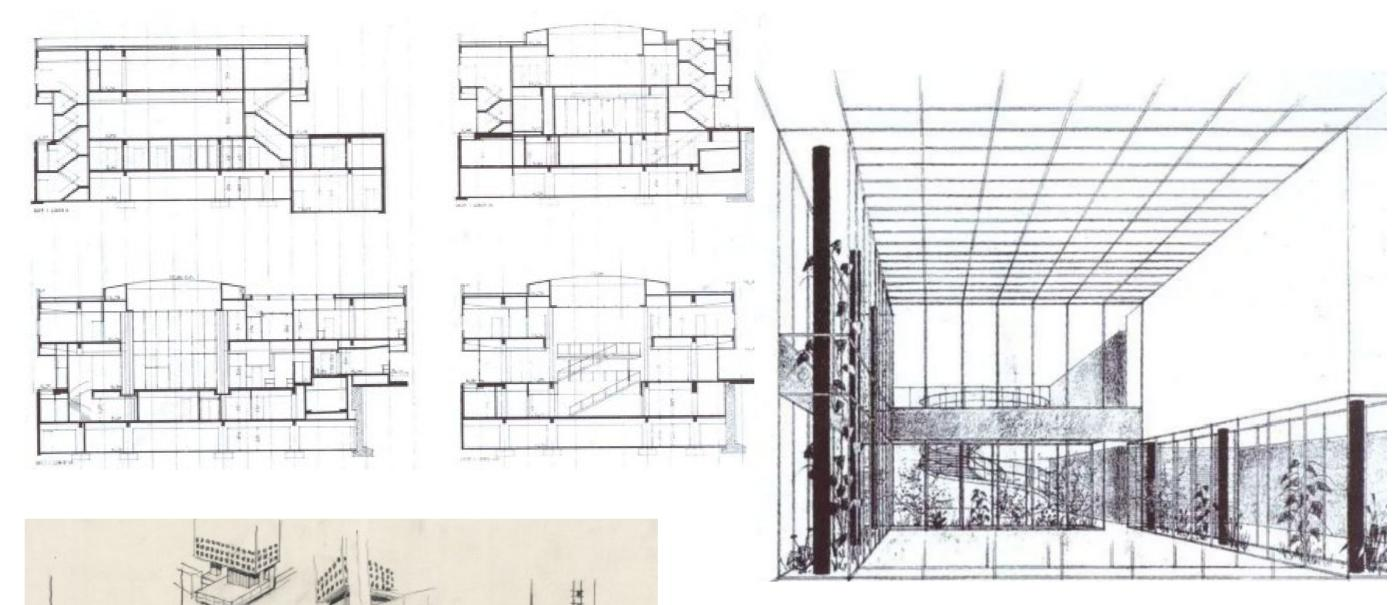





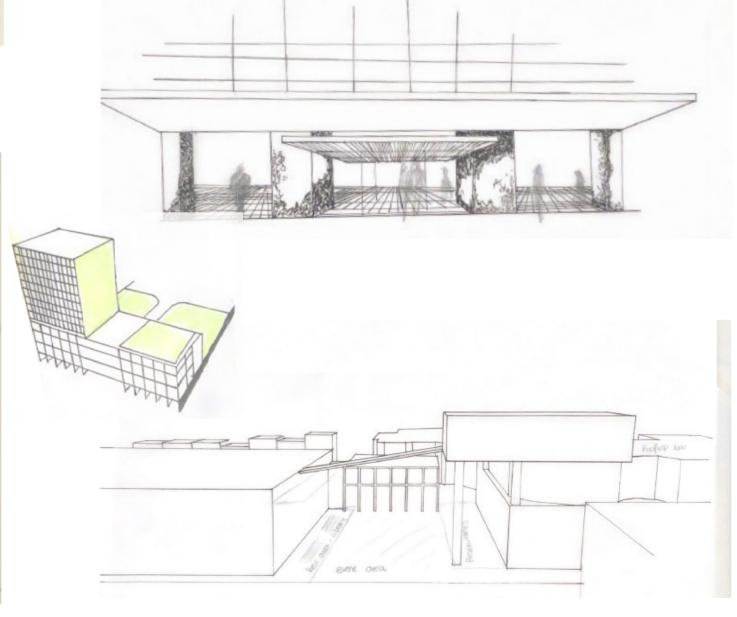
20th Century

SAS Royal Hotel by Arne Jacobsen Copenhagen 1960

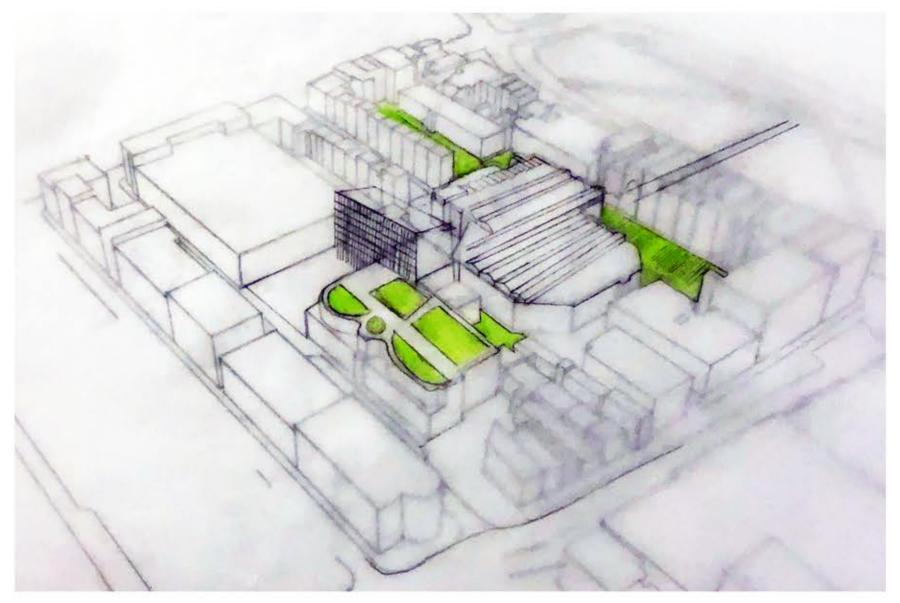








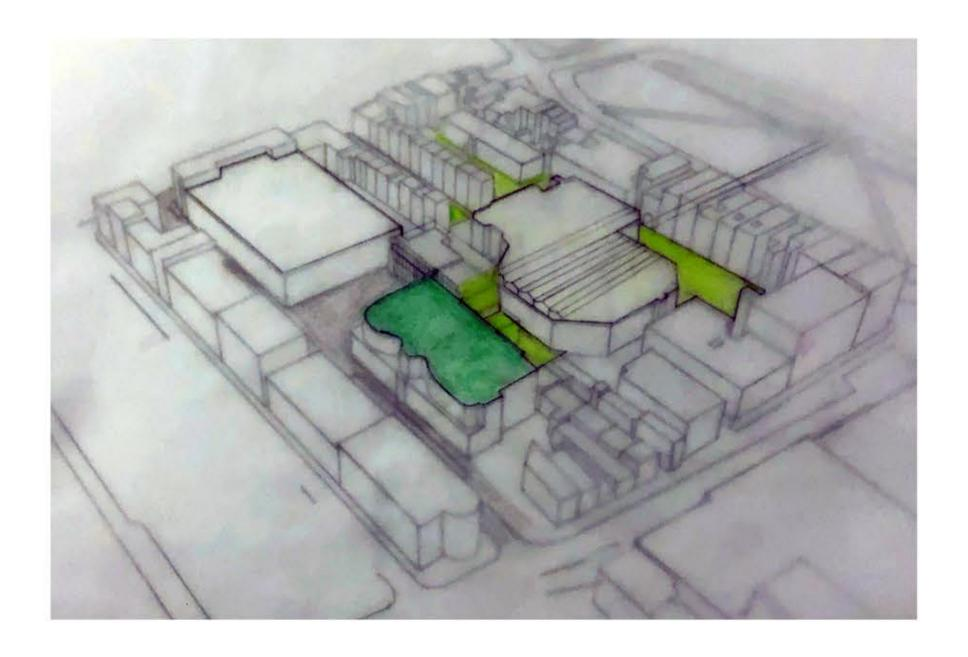
Concept Sketches



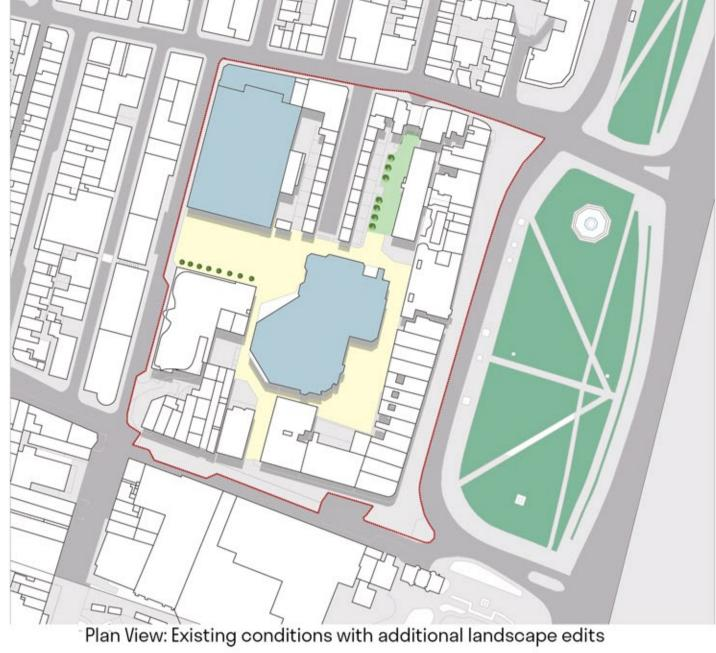
Aerial View - The main concept is to work the urban farm on the rooftop of the focus area and the proposed hotel will be an extension to the existing



Educational spaces are also essential due to the nearby nursery school



Concept scenarios





Plan View: Rooftop greenhouses on the Jubilee Library and the Swimming Pool Complex in relation to the rooftop hotel farm and the new proposed hotel




Existing



Intervention

















Activating the Jubilee Square by the use of different architectural language. The arches represent the extension of the existing restaurant

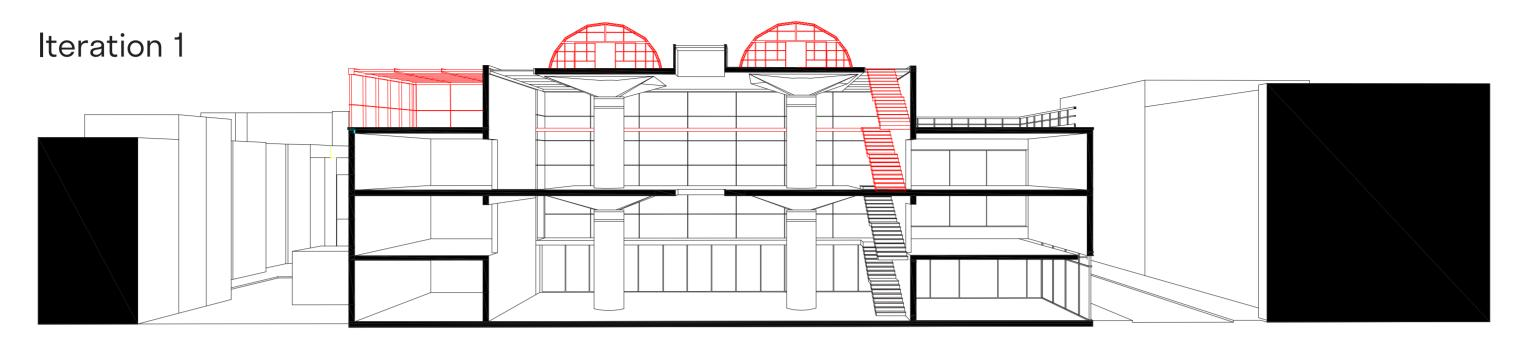


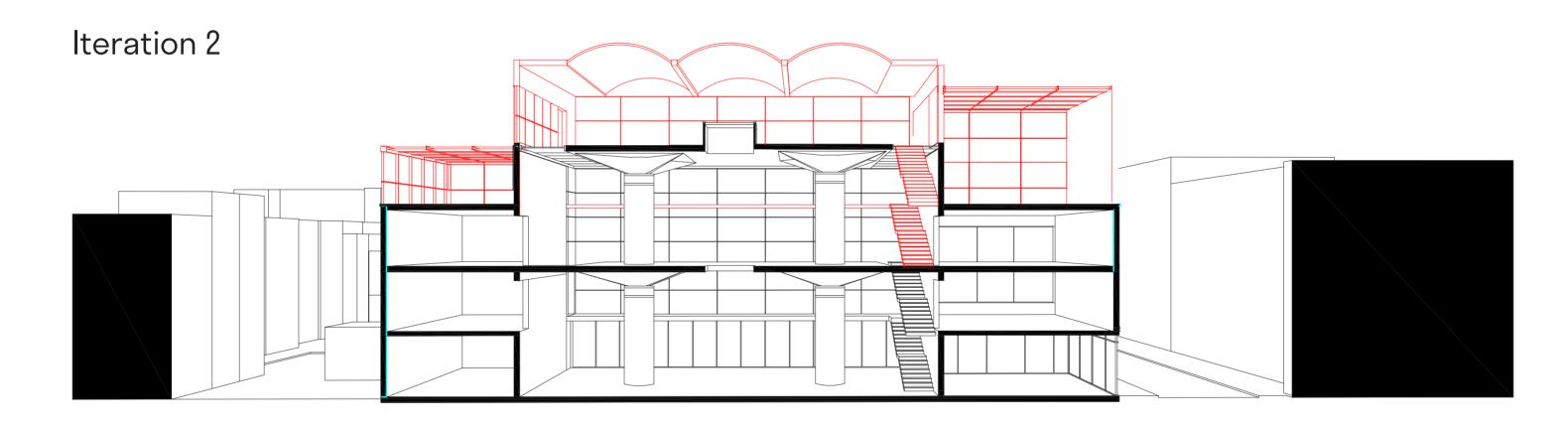




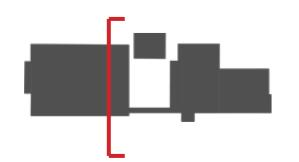
Urban Farm Section

Inspo: RIBA Exhibition _ Long Life Low Energy

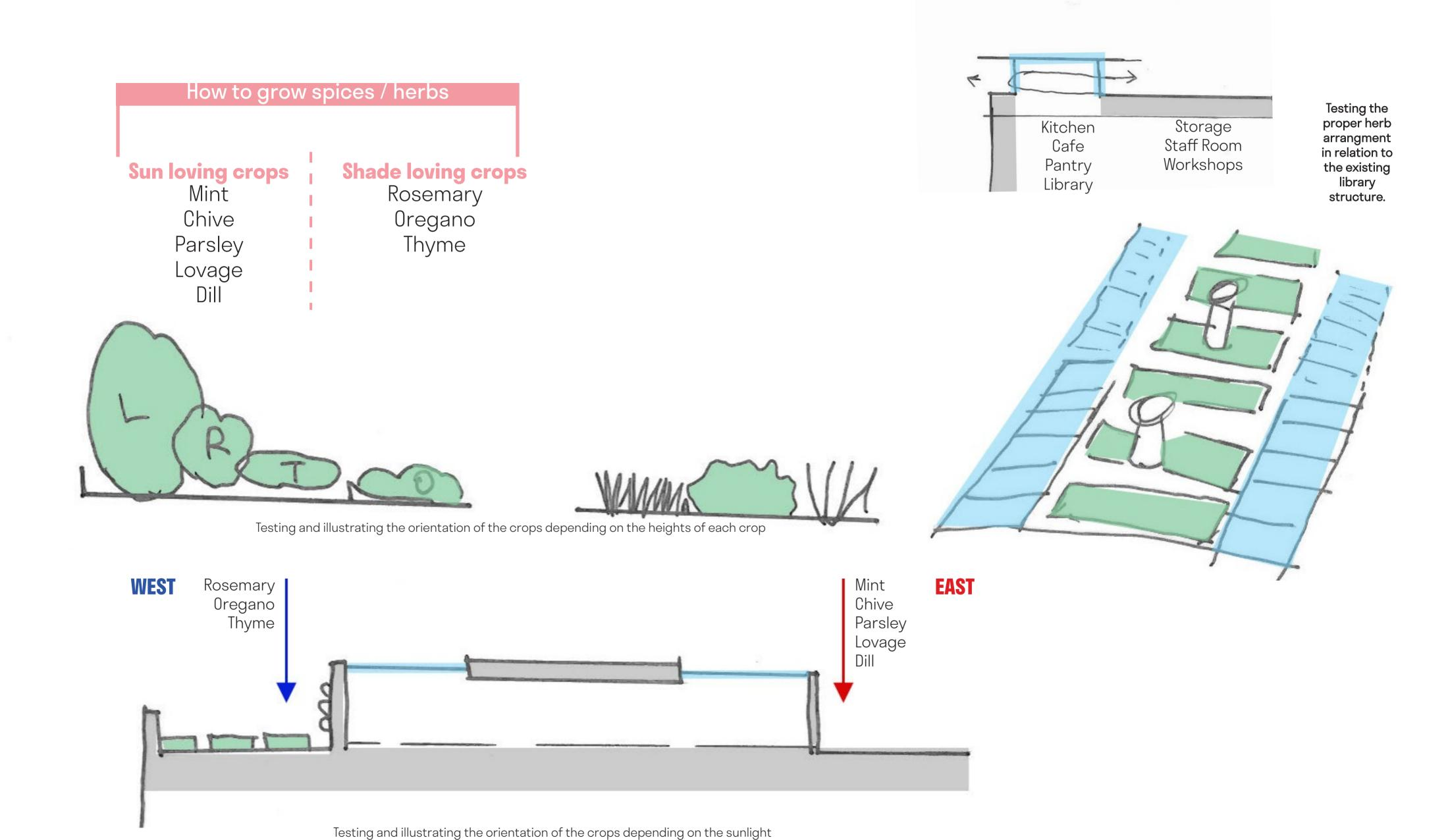




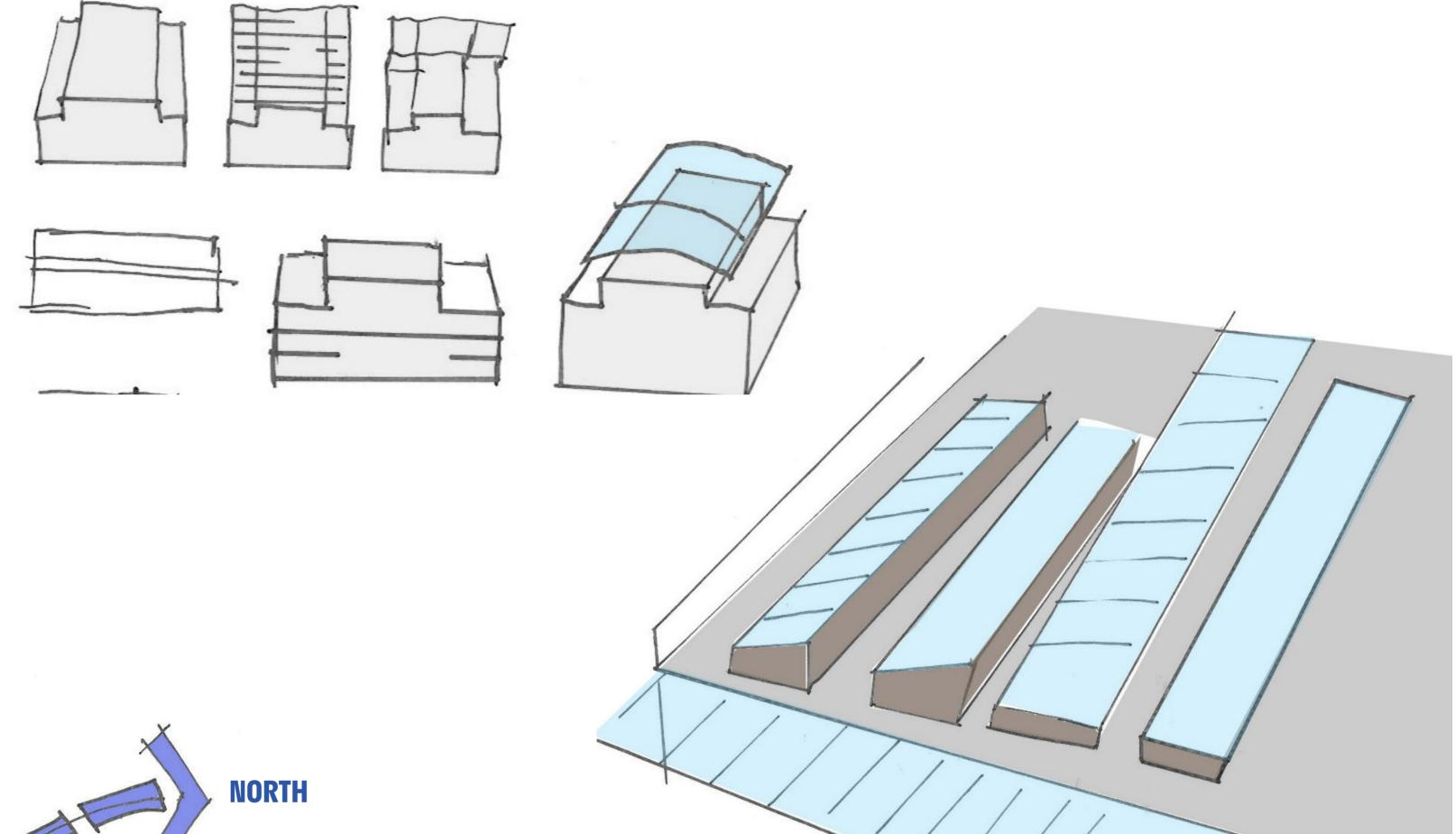


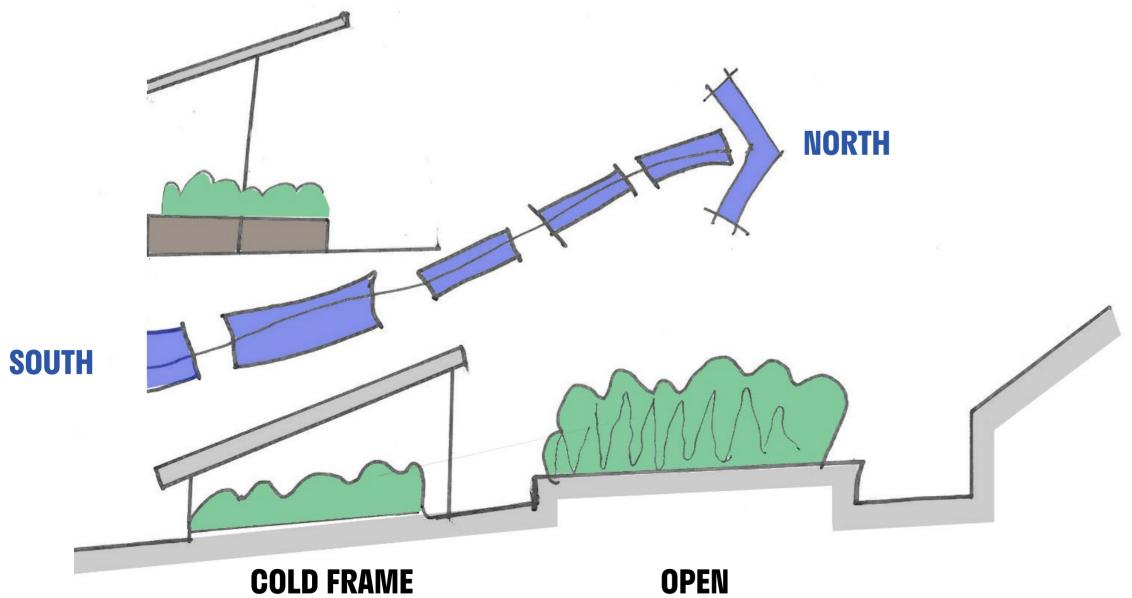


What & How to grow spices /herbs



Structure Strategy:
Testing and illustrating several possibilities of the urban farm. The structure that will cover the urban farm needs to be lightweight and not heavy. On the other hand, the urban farm can be semi-opened and cover the spacial elements where the urban farm can be left as opened.





The herbs will be grown into cold frames. In autumn they are useful in protecting cuttings and young plants from cooler, unsettled weather and the first frosts (but only mild frosts). In winter, coldframes and minigreenhouses can be used to shield alpines from rain and so prevent them from rotting.



Activating the new use of pizza express as an exhibitional and observatory space

Material Process

Inspo: RIBA Exhibition _ Long Life Low Energy




Tiles made with reusable materials such as oranges, crashed glass and cork



Made a molt to place the reusable stones




Mix with plaster and colour





These tiles consist of crashed glass with wood found from construction sites, and plaster stones (customised)

Reference 1

Island Quarter
By Jestico & Whiles











Reference 2

Guggenheim By Adam Khan

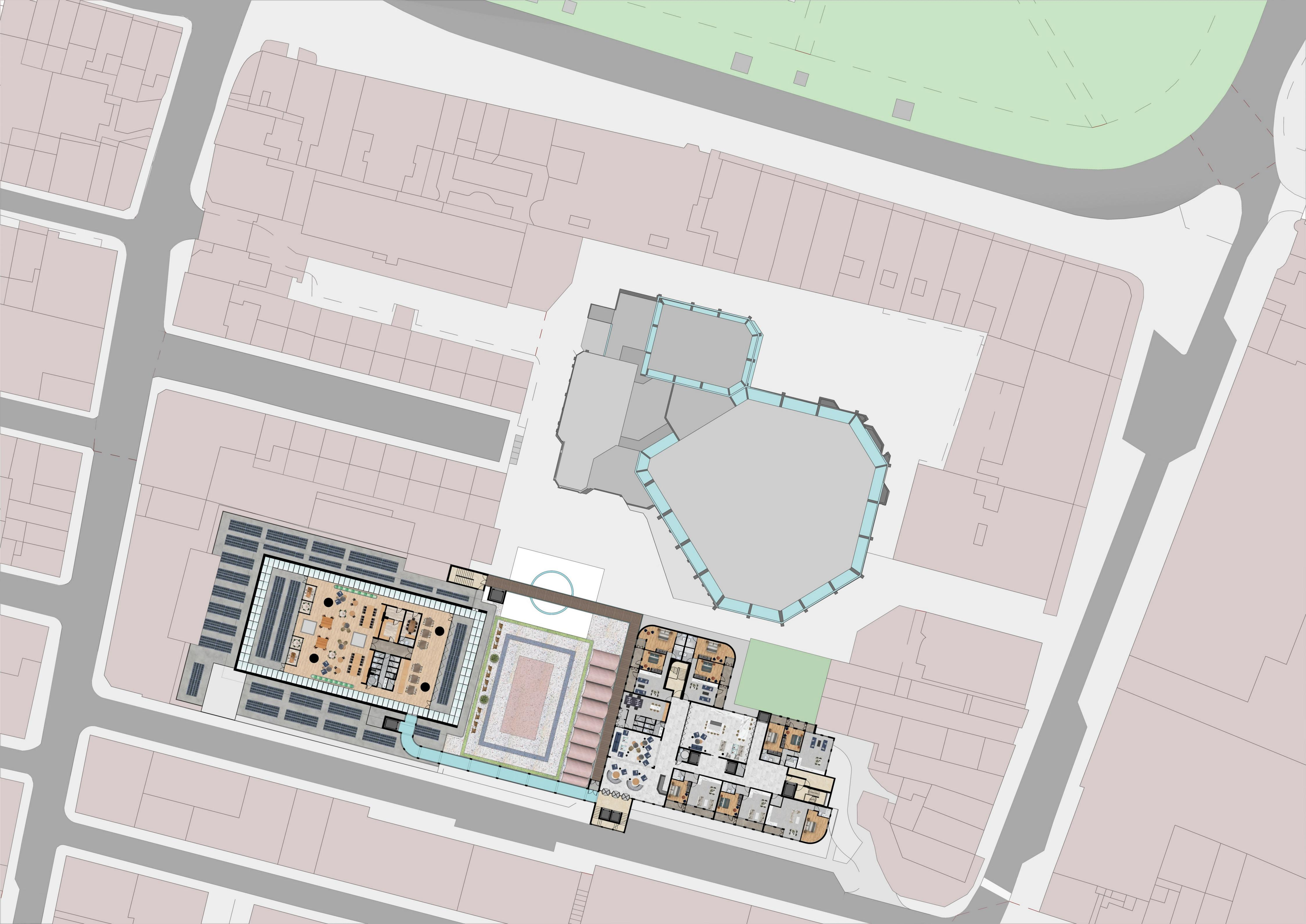


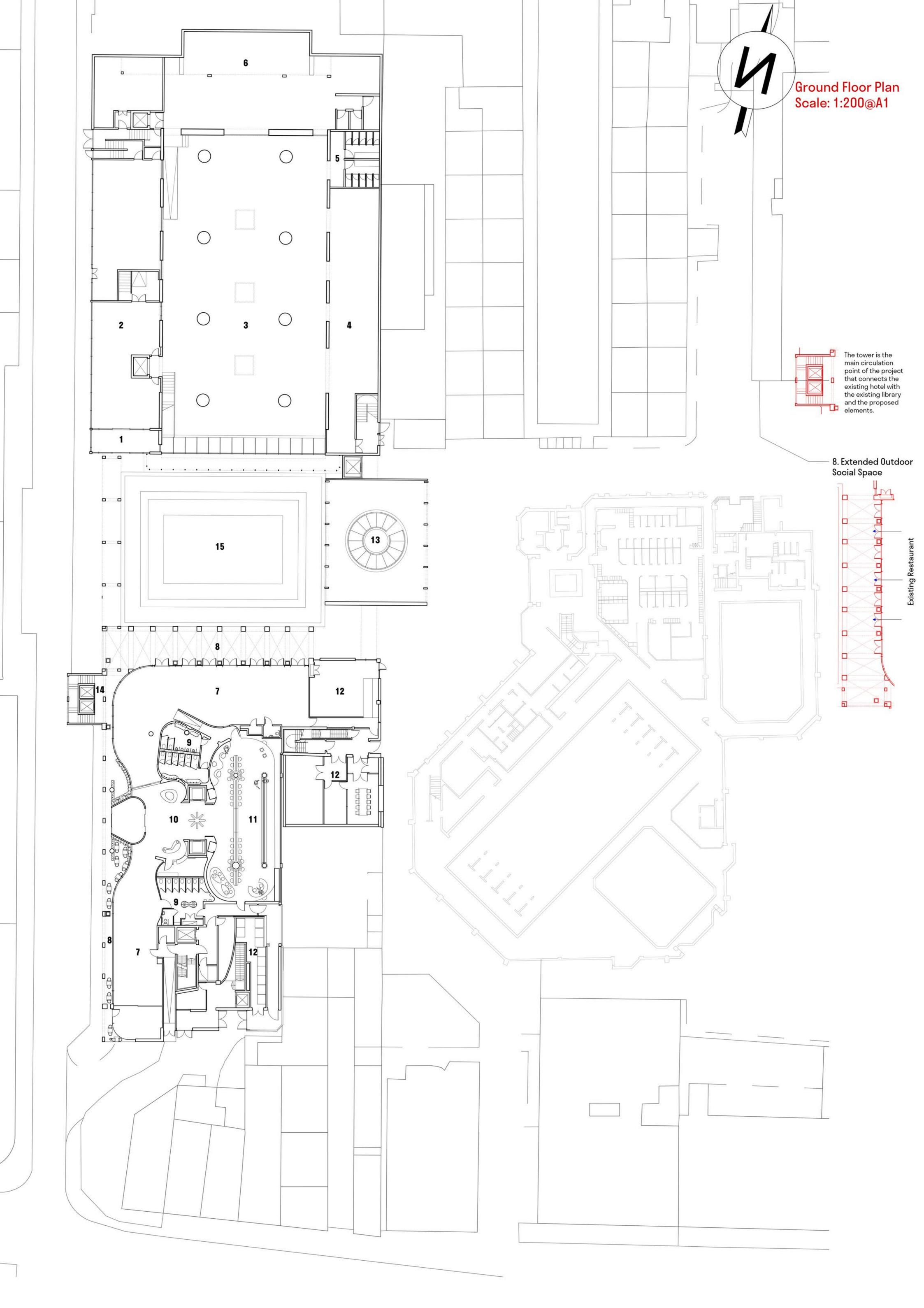


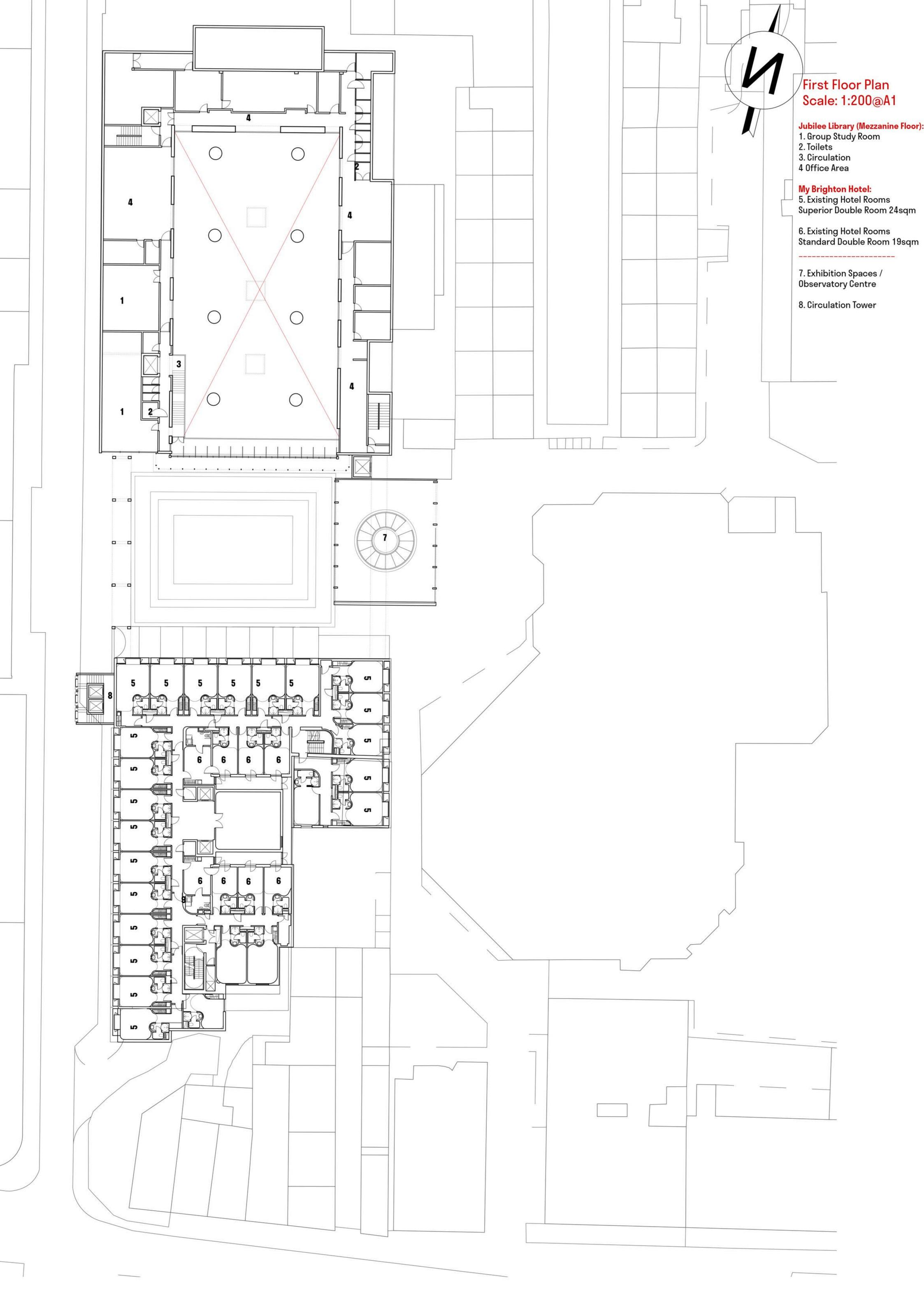


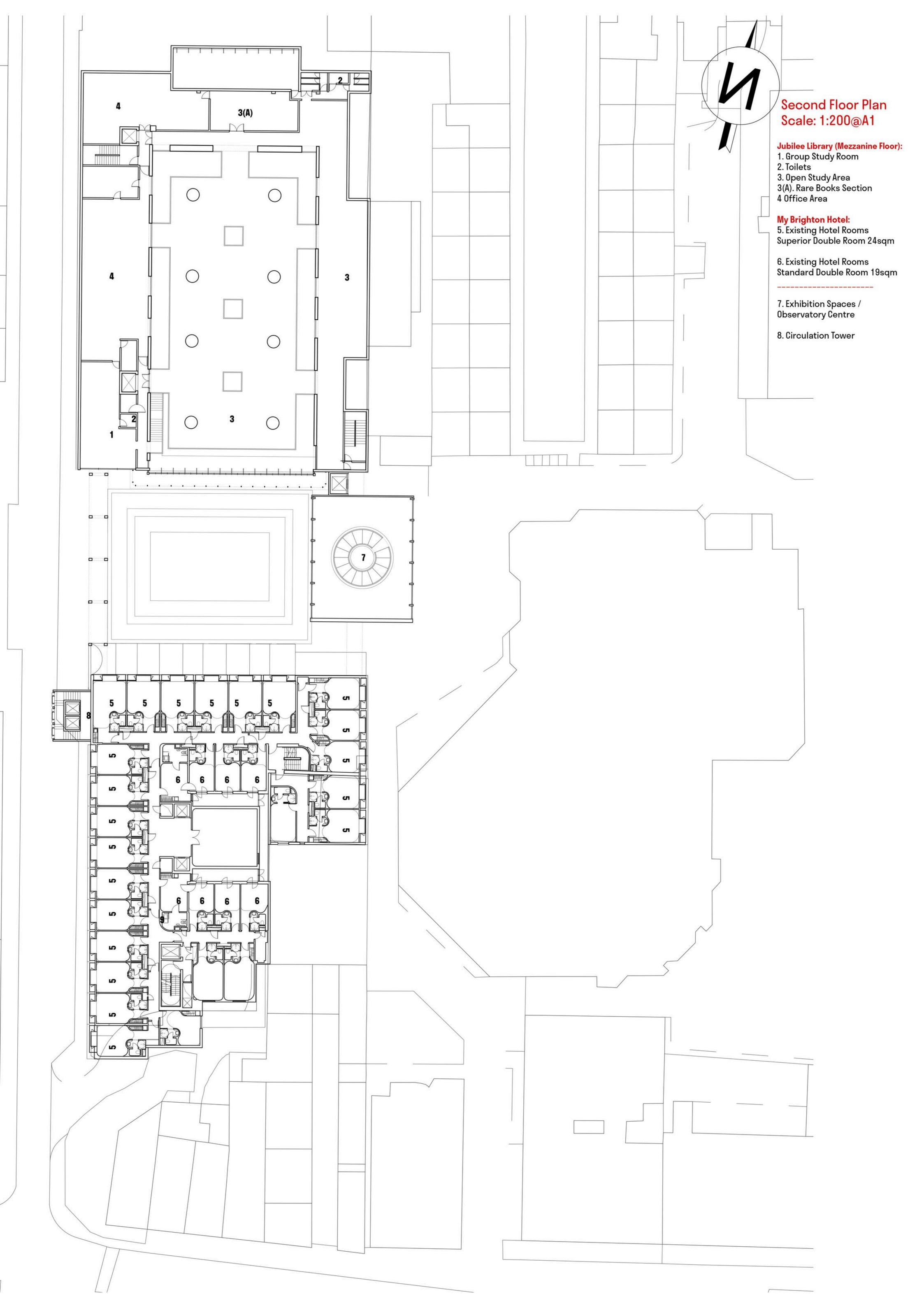


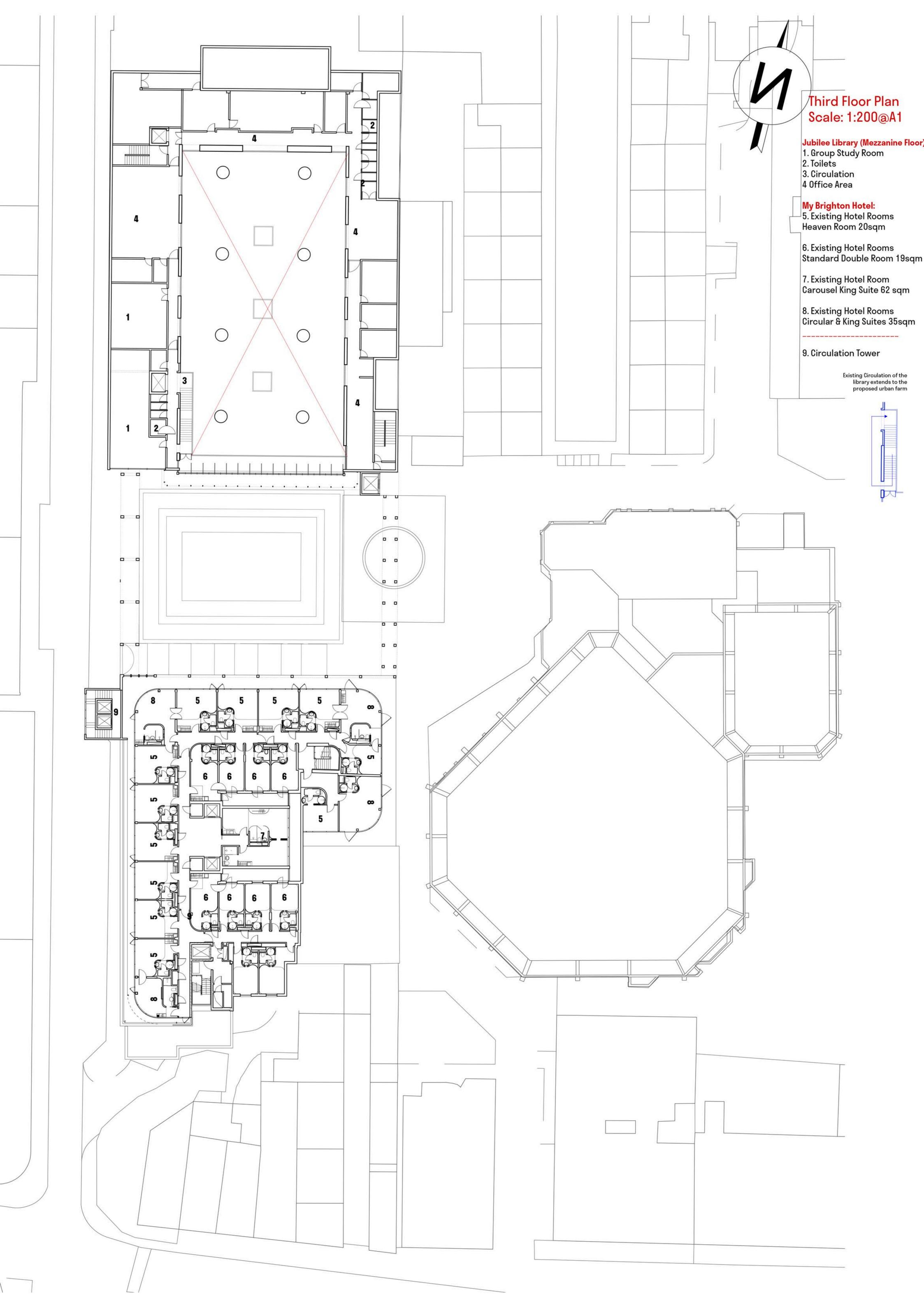


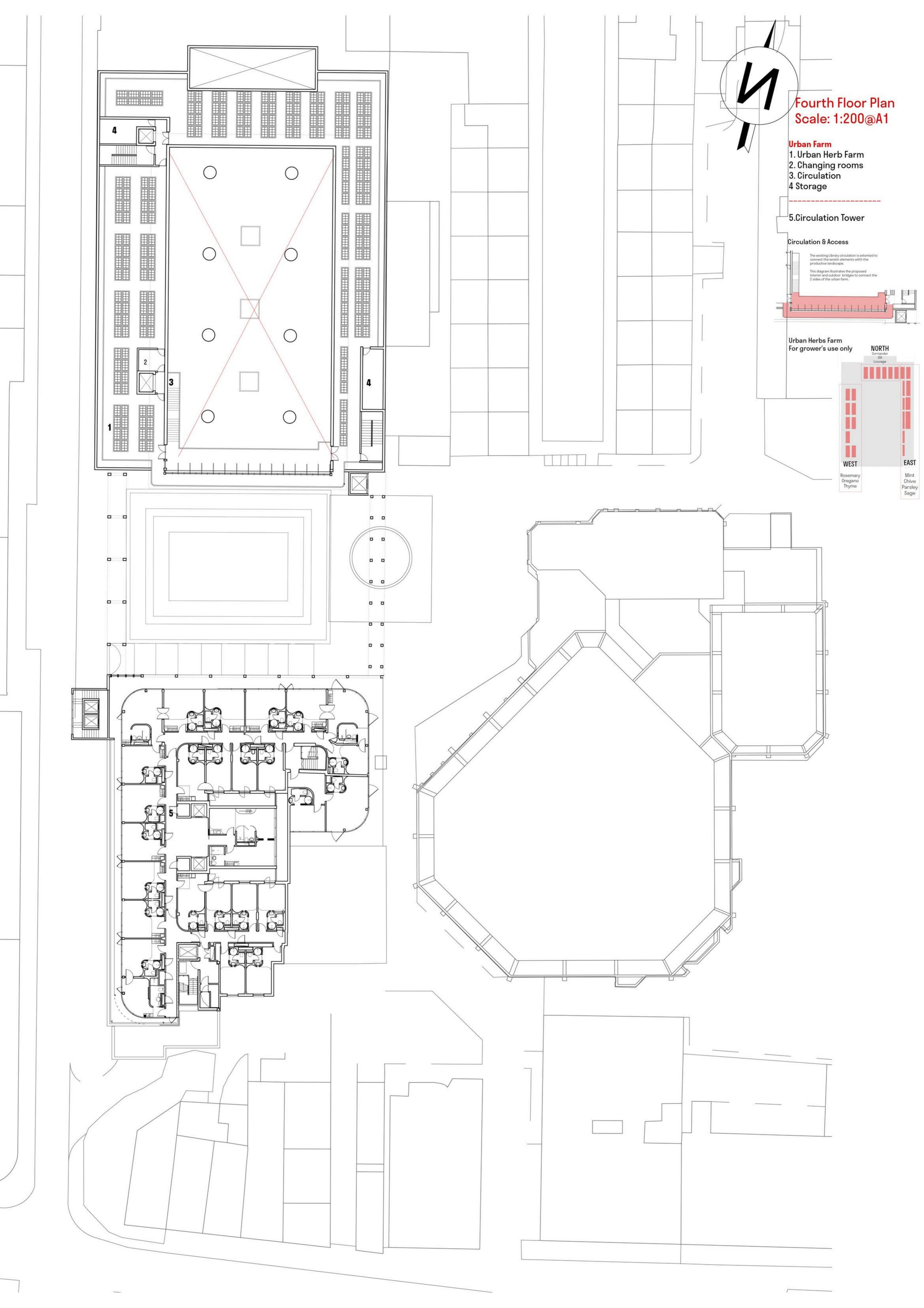


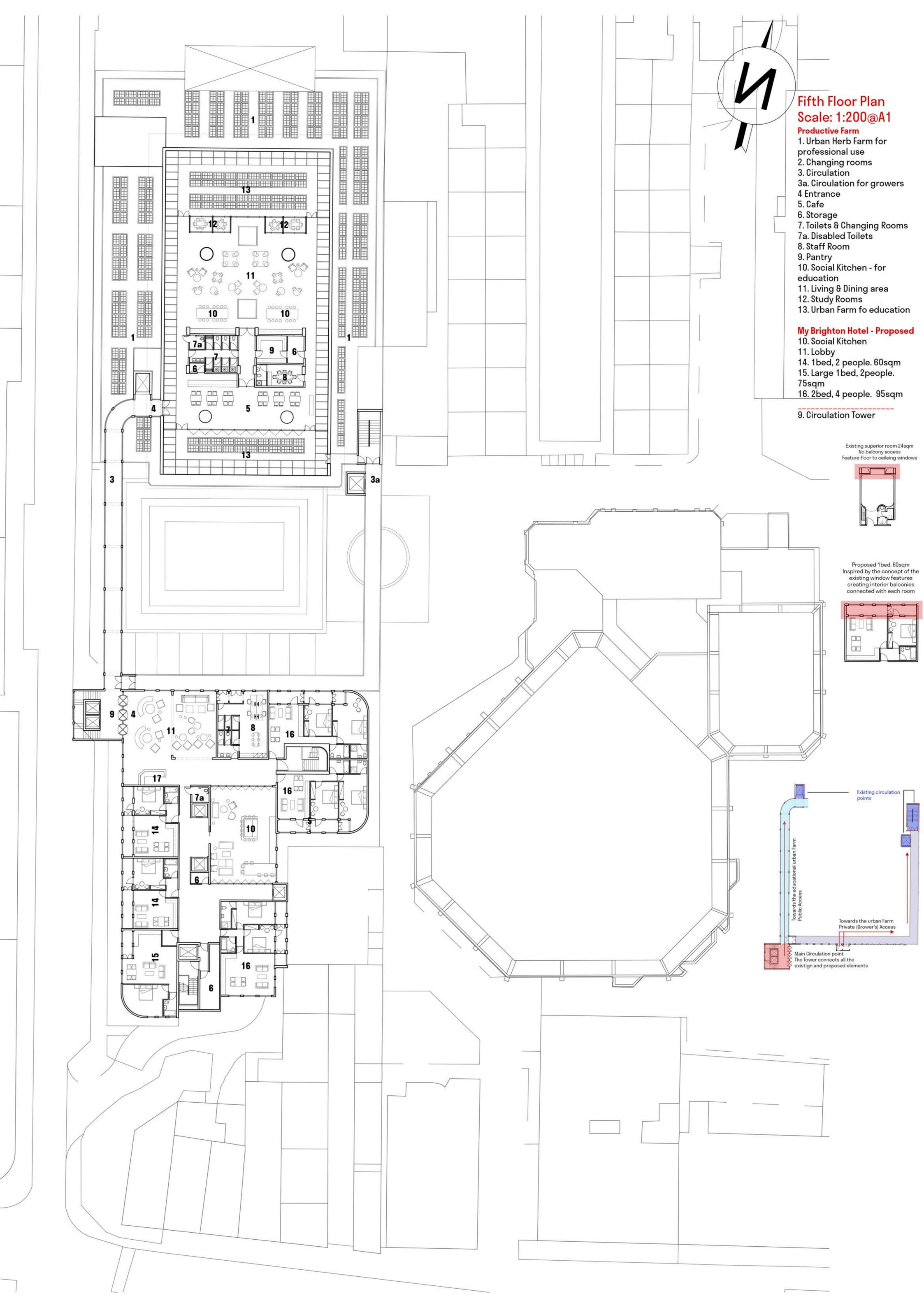


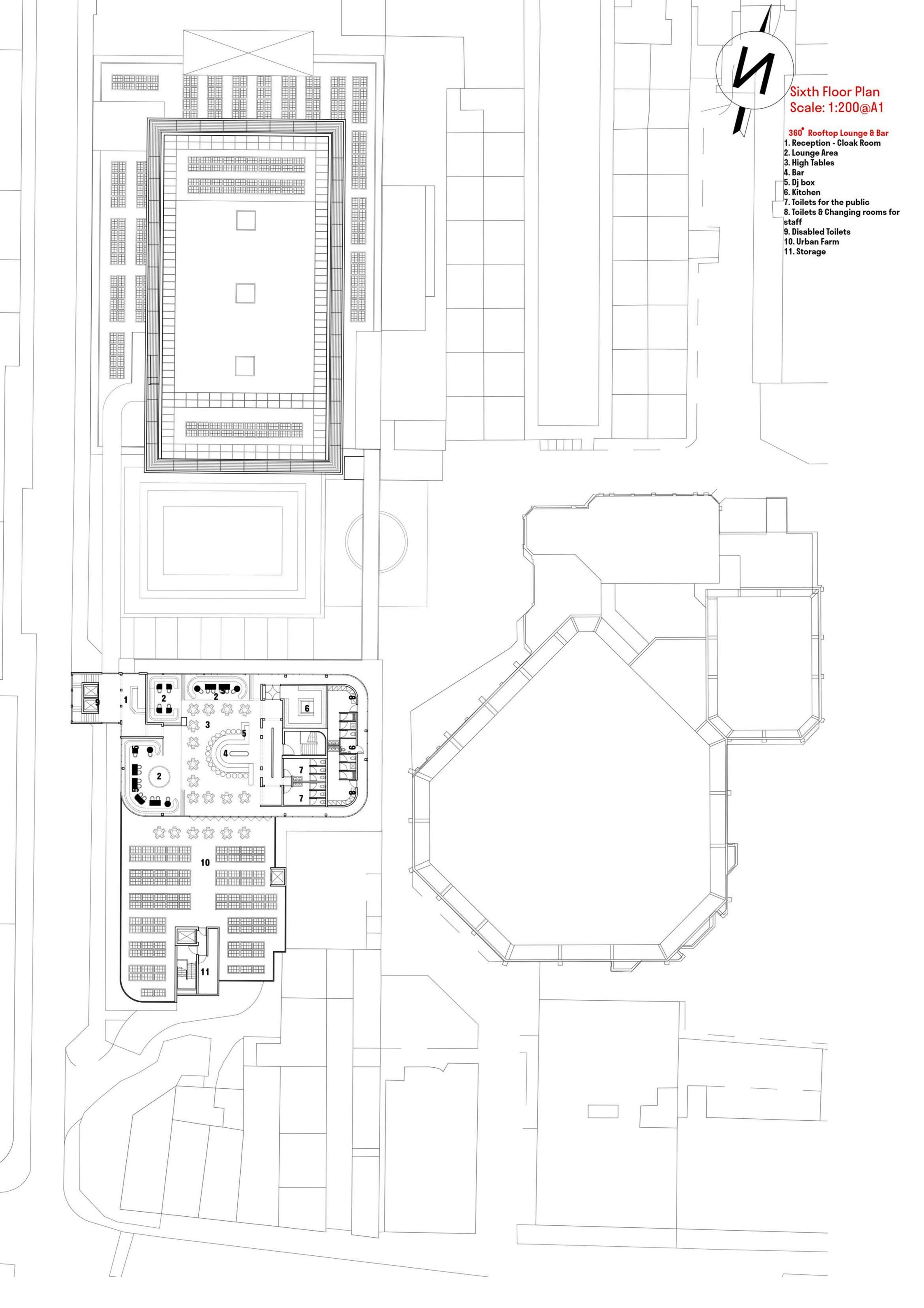






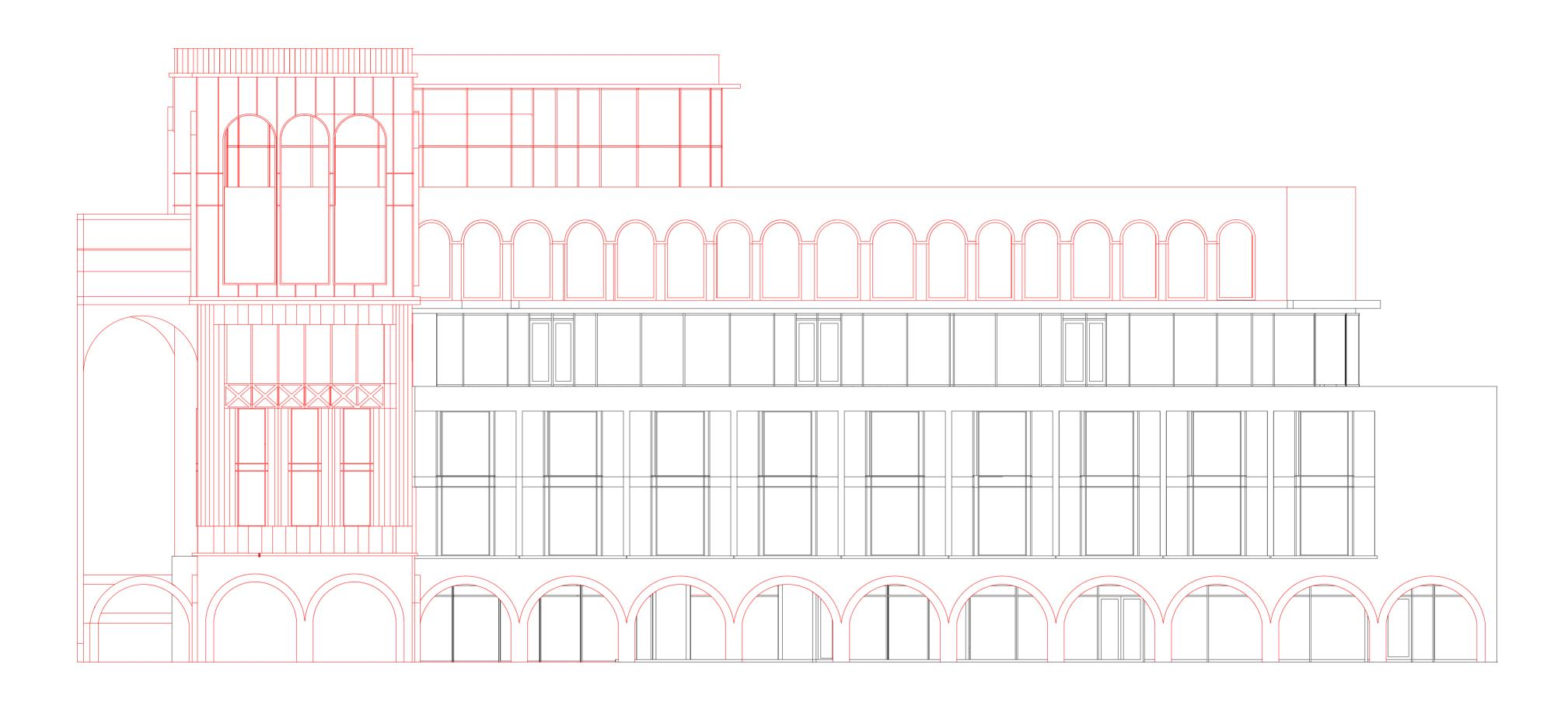






Proposed Elevation My Brighton Hotel & Apartments

West Elevation Scale 1:100

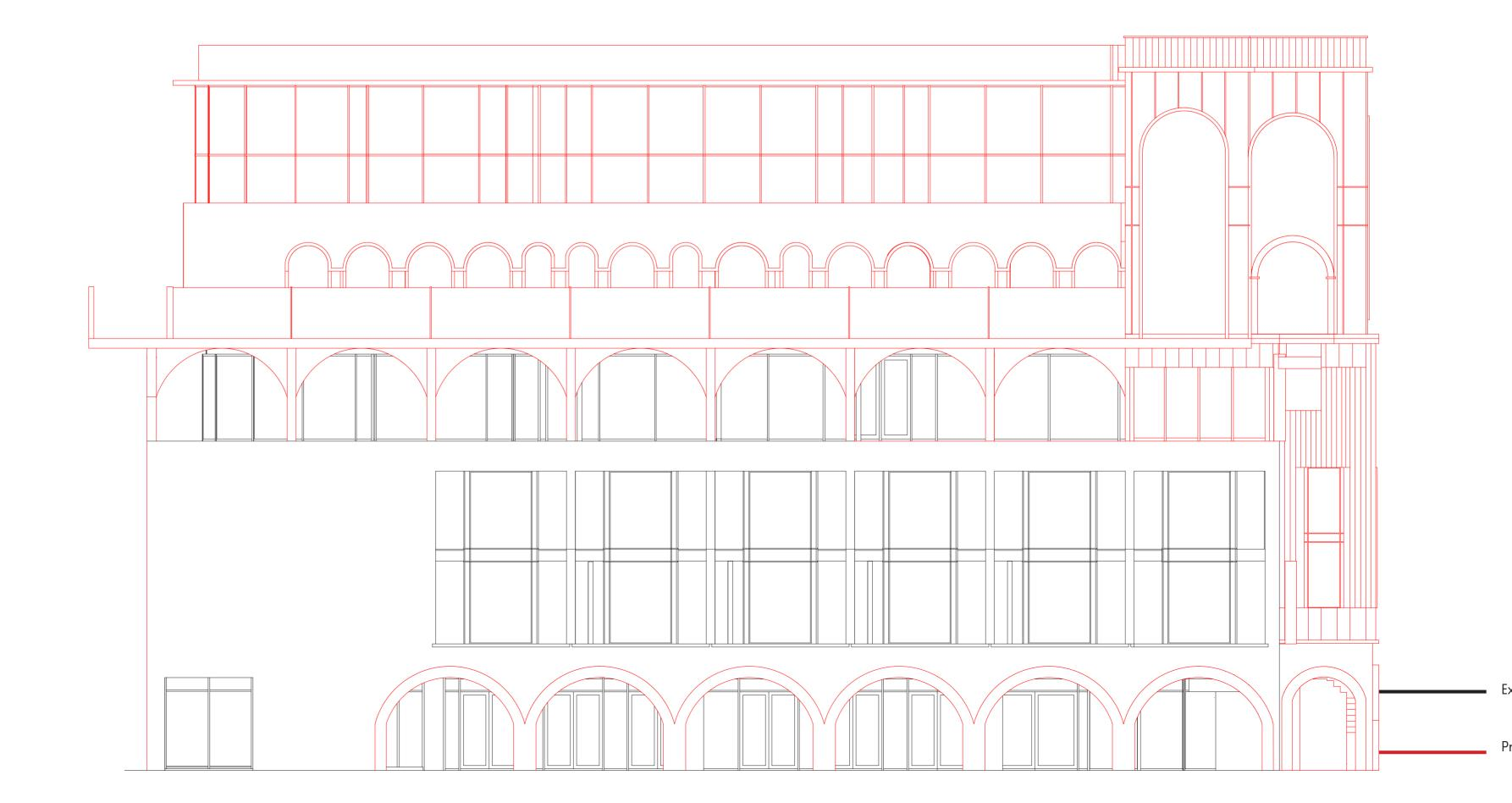


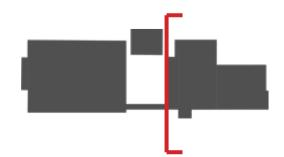


Proposed Elevation
My Brighton Hotel & Apartments

North Elevation Scale 1:100

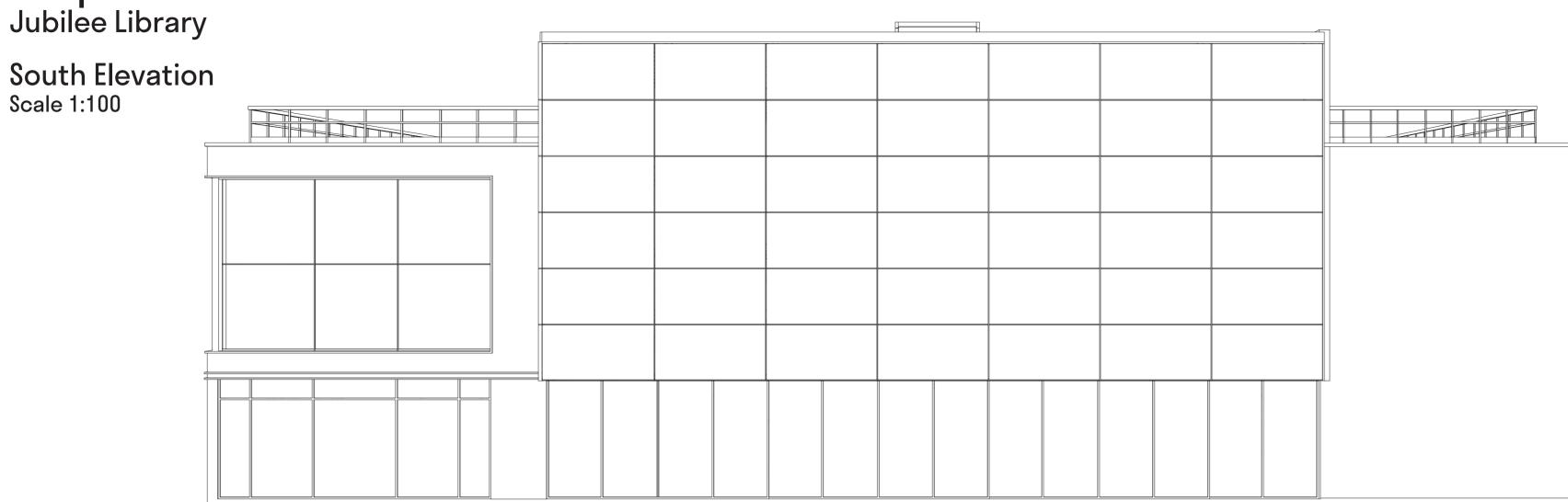


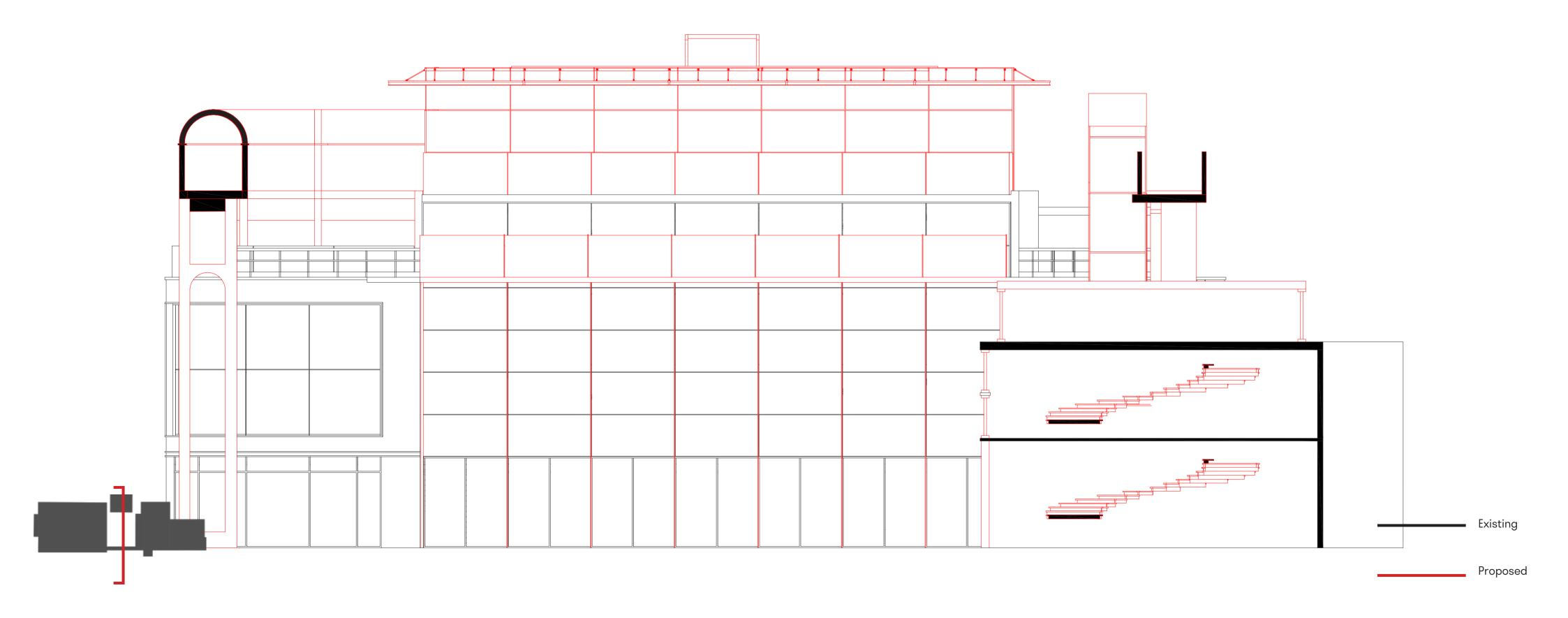




Proposed Section & Elevation

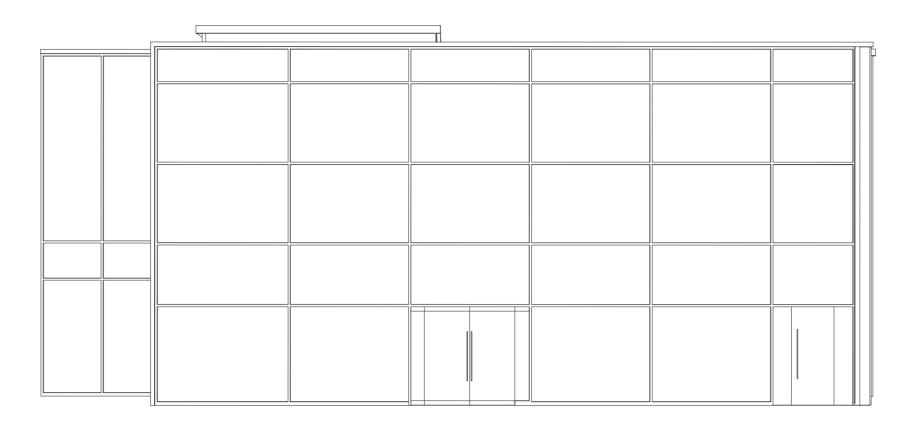
Jubilee Library

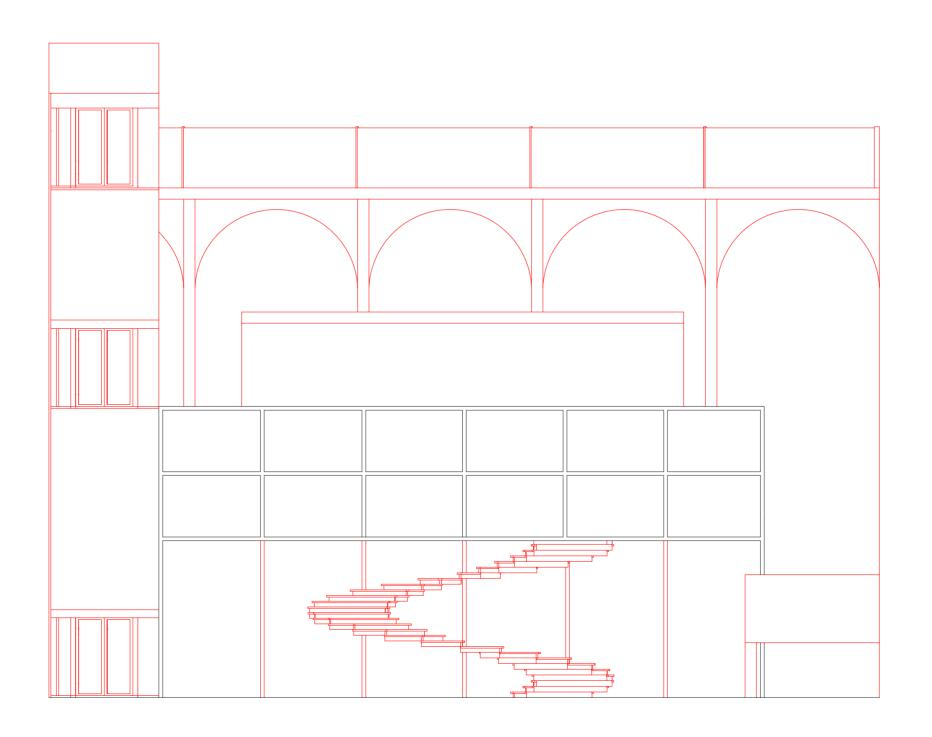




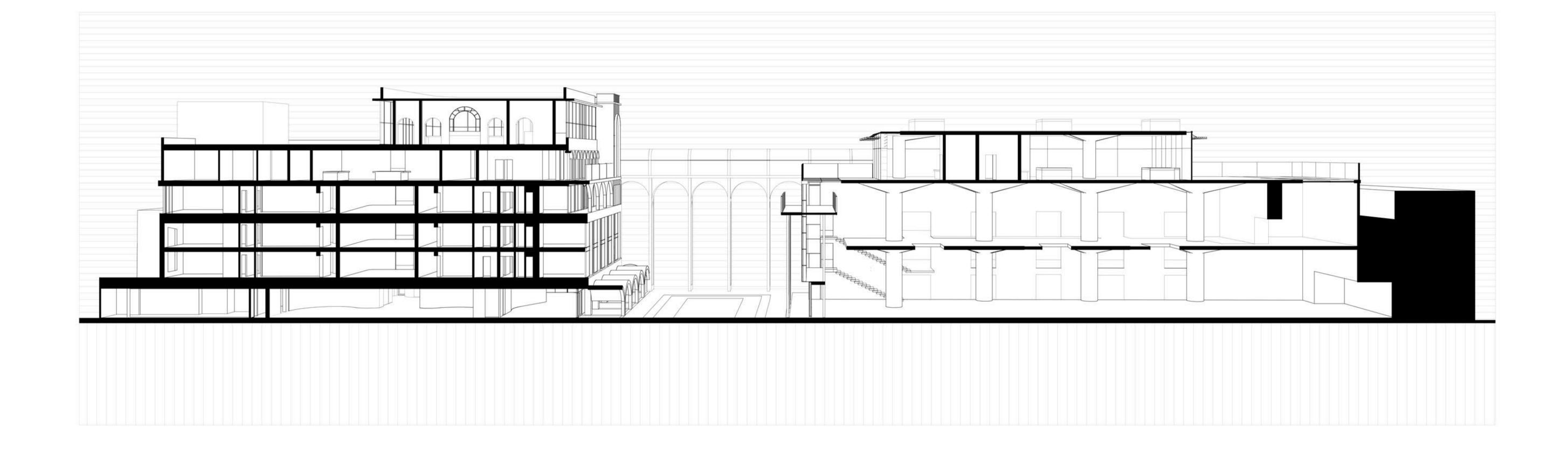
Proposed Elevation
Pizza Exppress -> Exhibition & Observatory space

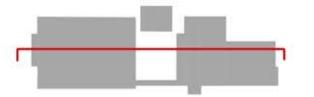
West Elevation Scale 1:100












My Brighton Hotel & Apartments 360 Rooftop Bar - Interior view



My Brighton Hotel & Apartments 360 Rooftop Bar - Interior view



Glazed Bridge



My Brighton Hotel & Apartments West Road View



My Brighton Hotel & Apartments 360 Rooftop Bar - Exterior View _ Urban Rooftop Farm



My Brighton Hotel & Apartments
Roomview towards the Jubilee Library building & the proposed urban farm



Proposed Jubilee Square The current pavement pattern act as a connection element to the 3 proposed buildings.



My Brighton Hotel & Apartments North View

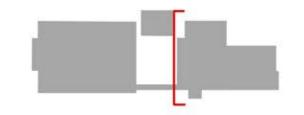


My Brighton Hotel & Apartments + Jubilee Library + Exhibition Space West Road View



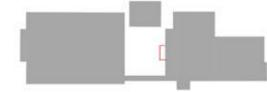
Proposed My Brighton Hotel North Elevation Scale 1:200





My Brighton Hotel Extended Restaurant View





Proposed Facade Scale 1:200



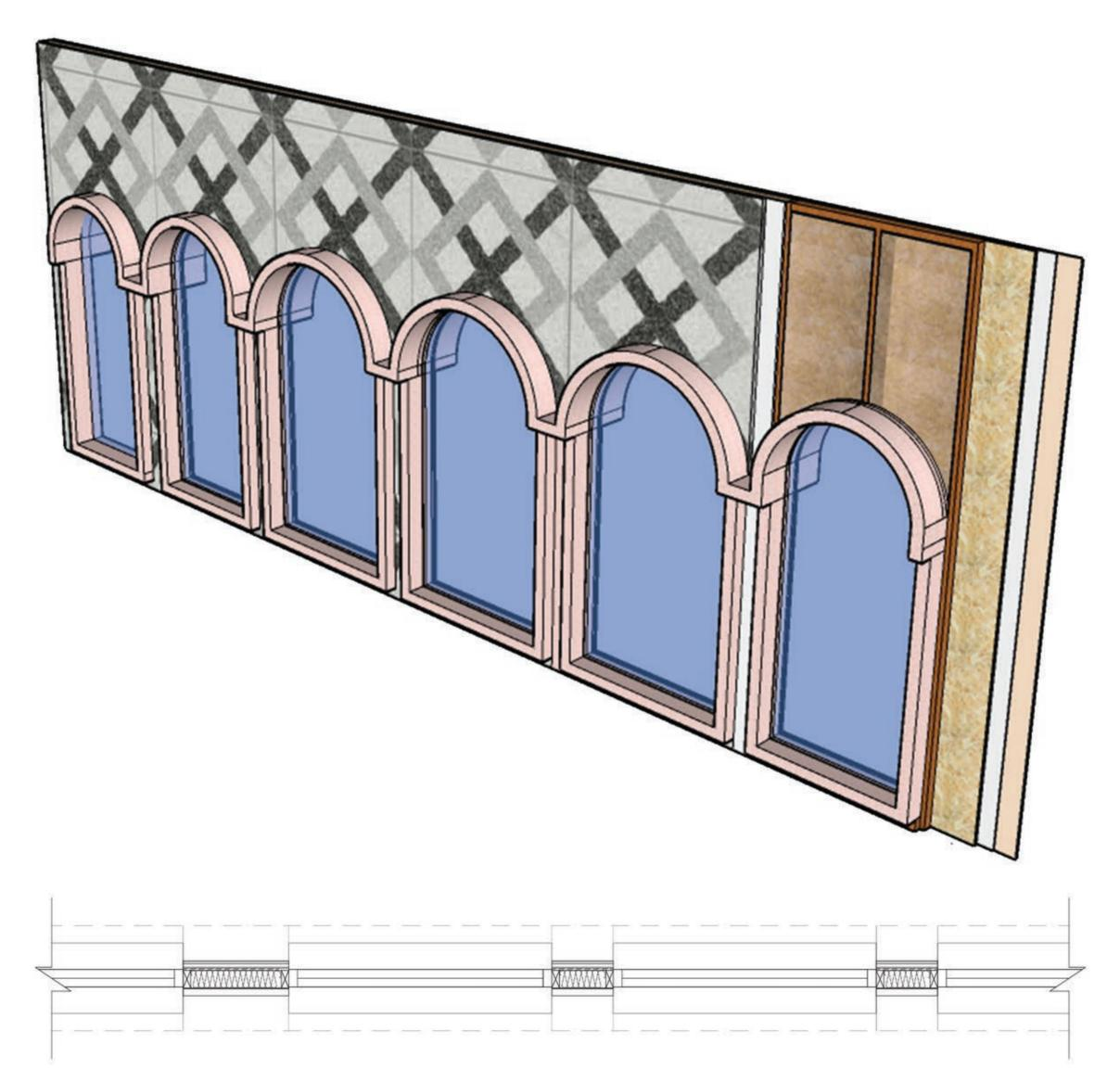


Detailed Section Steel Structure joints Existing Library - Urban Farm Scale: 1:20 External & Internal Louvers, to protect the building from overheating Existing glazed roof Structure Existing Concrete Slab Existing Proposed



Detailed Plan

Proposed Hotel Scale: 1:20



- Wall Covering 10mm Plasterboard 12.5

- Ventilated Cavity 20mm
 OSB 3 10mm
 Vertical Timber Studs every 450 mm
 Rockwool 100 mm
 Tile Adhessive 10mm
 Terrazzo Tile 50mm